

Command and Control Interface for Navigation (C2INav)

Version 1.0

OMG Document Number: formal/21-02-01

Release Date: March 2021

Standard Document URL: http://www.omg.org/spec/C2INAV/1.0/

Machine Consumable Files:

Normative:

https://www.omg.org/spec/C2INAV/20200501/IDL/org omg c4i Domain Model Navigation Domain.idl

https://www.omg.org/spec/C2INAV/20200501/IDL/org omg c4i Domain Model Navigation Domain Navigation Accuracy.idl

https://www.omg.org/spec/C2INAV/20200501/IDL/org omg c4i Domain Model Navigation Domain Attitude.idl

https://www.omg.org/spec/C2INAV/20200501/IDL/org omg c4i Domain Model Navigation Domain Attitude Offset Report.idl

https://www.omg.org/spec/C2INAV/20200501/IDL/org_omg_c4i_Domain_Model_Navigation_Domain_Attitude_Ext.idl

https://www.omg.org/spec/C2INAV/20200501/IDL/org_omg_c4i_Domain_Model_Navigation_Domain_Depth.idl

https://www.omg.org/spec/C2INAV/20200501/IDL/org_omg_c4i_Domain_Model_Navigation_Domain_Position.idl

https://www.omg.org/spec/C2INAV/20200501/IDL/org omg c4i Domain Model Navigation Domain Position Ext.idl

https://www.omg.org/spec/C2INAV/20200501/IDL/org_omg_c4i_Domain_Model_Navigation_Domain_Reporting.idl

https://www.omg.org/spec/C2INAV/20200501/IDL/org omg c4i Domain Model Navigation Domain Reporting Navigation Report.idl

https://www.omg.org/spec/C2INAV/20200501/IDL/org_omg_c4i_Domain_Model_Navigation_Domain_Reporting_Ext.idl

https://www.omg.org/spec/C2INAV/20200501/IDL/org omg c4i Domain Model Navigation Domain Requests.idl

USE OF SPECIFICATION - TERMS, CONDITIONS & NOTICES

The material in this document details an Object Management Group specification in accordance with the terms, conditions and notices set forth below. This document does not represent a commitment to implement any portion of this specification in any company's products. The information contained in this document is subject to change without notice.

LICENSES

The companies listed above have granted to the Object Management Group, Inc. (OMG) a nonexclusive, royalty-free, paid up, worldwide license to copy and distribute this document and to modify this document and distribute copies of the modified version. Each of the copyright holders listed above has agreed that no person shall be deemed to have infringed the copyright in the included material of any such copyright holder by reason of having used the specification set forth herein or having conformed any computer software to the specification.

Subject to all of the terms and conditions below, the owners of the copyright in this specification hereby grant you a fully-paid up, non-exclusive, nontransferable, perpetual, worldwide license (without the right to sublicense), to use this specification to create and distribute software and special purpose specifications that are based upon this specification, and to use, copy, and distribute this specification as provided under the Copyright Act; provided that: (1) both the copyright notice identified above and this permission notice appear on any copies of this specification; (2) the use of the specifications is for informational purposes and will not be copied or posted on any network computer or broadcast in any media and will not be otherwise resold or transferred for commercial purposes; and (3) no modifications are made to this specification. This limited permission automatically terminates without notice if you breach any of these terms or conditions. Upon termination, you will destroy immediately any copies of the specifications in your possession or control.

PATENTS

The attention of adopters is directed to the possibility that compliance with or adoption of OMG specifications may require use of an invention covered by patent rights. OMG shall not be responsible for identifying patents for which a license may be required by any OMG specification, or for conducting legal inquiries into the legal validity or scope of those patents that are brought to its attention. OMG specifications are prospective and advisory only. Prospective users are responsible for protecting themselves against liability for infringement of patents.

GENERAL USE RESTRICTIONS

Any unauthorized use of this specification may violate copyright laws, trademark laws, and communications regulations and statutes. This document contains information which is protected by copyright. All Rights Reserved. No part of this work covered by copyright herein may be reproduced or used in any form or by any means--graphic, electronic, or mechanical, including photocopying, recording, taping, or information storage and retrieval systems--without permission of the copyright owner.

DISCLAIMER OF WARRANTY

WHILE THIS PUBLICATION IS BELIEVED TO BE ACCURATE, IT IS PROVIDED "AS IS" AND MAY CONTAIN ERRORS OR MISPRINTS. THE OBJECT MANAGEMENT GROUP AND THE COMPANIES LISTED ABOVE MAKE NO WARRANTY OF ANY KIND, EXPRESS OR IMPLIED, WITH REGARD TO THIS PUBLICATION, INCLUDING BUT NOT LIMITED TO ANY WARRANTY OF TITLE OR OWNERSHIP, IMPLIED WARRANTY OF MERCHANTABILITY OR WARRANTY OF FITNESS FOR A PARTICULAR PURPOSE OR USE. IN NO EVENT SHALL THE OBJECT MANAGEMENT GROUP OR ANY OF THE COMPANIES LISTED ABOVE BE LIABLE FOR ERRORS CONTAINED HEREIN OR FOR DIRECT, INDIRECT, INCIDENTAL, SPECIAL, CONSEQUENTIAL, RELIANCE OR COVER DAMAGES, INCLUDING LOSS OF PROFITS, REVENUE, DATA OR USE, INCURRED BY ANY USER OR ANY THIRD PARTY IN CONNECTION WITH THE FURNISHING, PERFORMANCE, OR USE OF THIS MATERIAL, EVEN IF ADVISED OF THE POSSIBILITY OF SUCH DAMAGES.

The entire risk as to the quality and performance of software developed using this specification is borne by you. This disclaimer of warranty constitutes an essential part of the license granted to you to use this specification.

RESTRICTED RIGHTS LEGEND

Use, duplication or disclosure by the U.S. Government is subject to the restrictions set forth in subparagraph (c) (1) (ii) of The Rights in Technical Data and Computer Software Clause at DFARS 252.227-7013 or in subparagraph (c)(1) and (2) of the Commercial Computer Software - Restricted Rights clauses at 48 C.F.R. 52.227-19 or as specified in 48 C.F.R. 227-7202-2 of the DoD F.A.R. Supplement and its successors, or as specified in 48 C.F.R. 12.212 of the Federal Acquisition Regulations and its successors, as applicable. The specification copyright owners are as indicated above and may be contacted through the Object Management Group, 9C Medway Rd, PMB 274, Milford, MA 01757, U.S.A.

TRADEMARKS

CORBA®, CORBA logos®, FIBO®, Financial Industry Business Ontology®, FINANCIAL INSTRUMENT GLOBAL IDENTIFIER®, IIOP®, IMM®, Model Driven Architecture®, MDA®, Object Management Group®, OMG®, OMG Logo®, SoaML®, SOAML®, SysML®, UAF®, Unified Modeling Language®, UML®, UML Cube Logo®, VSIPL®, and XMI® are registered trademarks of the Object Management Group, Inc.

For a complete list of trademarks, see: https://www.omg.org/legal/tm_list.htm. All other products or company names mentioned are used for identification purposes only and may be trademarks of their respective owners.

COMPLIANCE

The copyright holders listed above acknowledge that the Object Management Group (acting itself or through its designees) is and shall at all times be the sole entity that may authorize developers, suppliers and sellers of computer software to use certification marks, trademarks or other special designations to indicate compliance with these materials.

Software developed under the terms of this license may claim compliance or conformance with this specification if and only if the software compliance is of a nature fully matching the applicable compliance points as stated in the specification. Software developed only partially matching the applicable compliance points may claim only that the software was based on this specification, but may not claim compliance or conformance with this specification. In the event that testing suites are implemented or approved by Object Management Group, Inc., software developed using this specification may claim compliance or conformance with the specification only if the software satisfactorily completes the testing suites.

OMG's Issue Reporting Procedure

All OMG specifications are subject to continuous review and improvement. As part of this process we encourage readers to report any ambiguities, inconsistencies, or inaccuracies they may find by completing the Issue Reporting Form listed on the main web page https://www.omg.org, under Documents, Report a Bug/Issue.

Table of Contents

1 Scope	1
2 Conformance	1
3 Normative References	1
4 Terms and definitions	2
5 Symbols	3
6 Additional Information	
7 Command and Control Interface for Navigation Systems7.1 Introduction	
7.2 Navigation_Domain7.2.1 accuracy_derivation_type	
7.2.2 navigation_accuracy_type	
7.2.4 Attitude7.2.5 Depth	13
7.2.6 Position7.2.7 Reporting	19
7.2.8 Reporting7.3 Navigation_Services	22
7.3.1 Navigation_CMS7.3.2 Navigation_Sub	
8 Domain Model Platform-Specific Models	
8.2 GraphQL PSM	
9 Service Model Platform-Specific Models	
9.2 GraphQL PSM	

Table of Figures

Figure 7-1: Navigation (Package diagram)	5
Figure 7-2: Navigation (Logical diagram)	6
Figure 7-3: Attitude (Logical diagram)	8
Figure 7-4 Attitude Ext (Logical diagram)	10
Figure 7-5 Depth (Logical diagram)	13
Figure 7-6: Position (Logical diagram)	15
Figure 7-7: Position Ext (Logical diagram)	18
Figure 7-8: Reporting (Logical diagram)	19
Figure 7-9: Reporting Ext (Logical diagram)	20
Figure 7-10: Requests (Logical diagram)	21
Figure 7-11: Basic Flow - Basic Reporting (Sequence diagram)	22
Figure 7-12: Basic Flow - Reporting Control - Default (Sequence diagram)	23
Figure 7-13: Basic Flow - Reporting Control - Specific (Sequence diagram)	24
Figure 7-14: Basic Flow - Specialist Data - Covariance (Sequence diagram)	25
Figure 7-15: Alternative Flow - Reporting Control - Specific (Sequence diagram)	26
Figure 7-16: Alternative Flow - Specialist Data - Covariance (Sequence diagram)	26
Figure 7-17: Service Interface Navigation (Logical diagram)	27

Table of Tables

Table 2-1: Conformance Points for C2lNav	1
Table 7-1: Attributes of IDLEnum accuracy_derivation_type	6
Table 7-2: Attributes of IDLStruct navigation_accuracy_type	6
Table 7-3: Attributes of IDLEnum navigation_derivation_kind_type	7
Table 7-4: Attributes of IDLStruct attitude_rotation_accuracy_typetype	8
Table 7-5: Attributes of IDLStruct attitude_rotation_type	9
Table 7-6: Attributes of IDLEnum measurement_kind_type	9
Table 7-7: Attributes of IDLStruct offset_report_type	10
Table 7-8: Attributes of IDLStruct attitude_rotation_rate_accuracy_type	11
Table 7-9: Attributes of IDLStruct attitude_rotation_rate_type	
Table 7-10: Attributes of IDLStruct position_offset_accuracy_type	12
Table 7-11: Attributes of IDLStruct position_offset_type	
Table 7-12: Attributes of IDLStruct velocity_offset_accuracy_type	12
Table 7-13: Attributes of IDLStruct velocity_offset_type	13
Table 7-14: Attributes of IDLStruct depth_report_type	
Table 7-15: Attributes of IDLStruct depth_accuracy_type	
Table 7-16: Attributes of IDLEnum altitude_measurement_type	
Table 7-17: Attributes of IDLStruct own_position_accuracy_type	
Table 7-18: Attributes of IDLStruct own_position_type	
Table 7-19: Attributes of IDLStruct own_velocity_accuracy_type	
Table 7-20: Attributes of IDLStruct own_velocity_type	
Table 7-21: Attributes of IDLEnum velocity_measurement_type	
Table 7-22: Attributes of IDLStruct own_acceleration_accuracy_type	
Table 7-23: Attributes of IDLStruct own_acceleration_type	19
Table 7-24: Attributes of IDLStruct navigation_report_type	20
Table 7-25: Attributes of IDLStruct navigation_covariance_type	
Table 7-26: Attributes of IDLStruct navigation_request_type	
Table 7-27: Methods of IDLInterface Navigation_CMS	27
Table 7-28: Methods of IDLInterface Navigation Sub	2.8

Preface

OMG

Founded in 1989, the Object Management Group, Inc. (OMG) is an open membership, not-for-profit computer industry standards consortium that produces and maintains computer industry specifications for interoperable, portable, and reusable enterprise applications in distributed, heterogeneous environments. Membership includes Information Technology vendors, end users, government agencies, and academia.

OMG member companies write, adopt, and maintain its specifications following a mature, open process. OMG's specifications implement the Model Driven Architecture® (MDA®), maximizing ROI through a full-lifecycle approach to enterprise integration that covers multiple operating systems, programming languages, middleware and networking infrastructures, and software development environments. OMG's specifications include: UML® (Unified Modeling LanguageTM); CORBA® (Common Object Request Broker Architecture); CWMTM (Common Warehouse MetamodelTM); and industry-specific standards for dozens of vertical markets.

More information on the OMG is available at https://www.omg.org/.

OMG Specifications

As noted, OMG specifications address middleware, modeling, and vertical domain frameworks. All OMG As noted, OMG specifications address middleware, modeling and vertical domain frameworks. All OMG Specifications are available from the OMG website at:

https://www.omg.org/spec

All of OMG's formal specifications may be downloaded without charge from our website. (Products implementing OMG specifications are available from individual suppliers.) Copies of specifications, available in PostScript and PDF format, may be obtained from the Specifications Catalog cited above or by contacting the Object Management Group, Inc. at:

OMG Headquarters 9C Medway Road, PMB 274 Milford, MA 01757 USA

Tel: +1-781-444-0404 Fax: +1-781-444-0320 Email: pubs@omg.org

Certain OMG specifications are also available as ISO standards. Please consult http://www.iso.org

Typographical Conventions

The type styles shown below are used in this document to distinguish programming statements from ordinary English. However, these conventions are not used in tables or section headings where no distinction is necessary. Times/Times New Roman - 10 pt.: Standard body text

Helvetica/Arial - 10 pt. Bold: OMG Interface Definition Language (OMG IDL) and syntax elements.

Courier/Courier New - 10 pt. Bold: Programming language elements.

Helvetica/Arial - 10 pt: Exceptions

1 Scope

This specification defines the interface between a Navigation System and Command and Control (C2) functions. It is concerned with the transfer of information regarding the location, movement, orientation, and local environment of the platform of which the Navigation System is a part to C2 functions.

2 Conformance

This specification defines conformance points to promote both applicability and interoperability. Services within the specification relating to control of the information reported and specialist parts of the data model are optional. The mandatory services within the interface relate to the transfer of basic information with the default behavior of the Navigation System.

Table 2-1: Conformance Points for C2INav

Conformance Point	Data Model Packages	Service Methods	Rationale
Basic Reporting	Navigation Domain, Navigation Domain::Attitude, Navigation Domain::Position	write_rotational_attitude, write_position, write_velocity	Supports a system where the most commonly used attributes are reported with the Navigation System's default behavior without any C2 control
Reporting Control	(Basic Reporting plus) Navigation Domain::Reporting	(Basic Reporting plus) request_navigation_data	Supports a system where the C2 system can control the Navigation System's reporting of the most commonly used attributes
Specialist Data	All Packages	All Services	Supports the whole specification in the Navigation System's reporting of specialist data subject to control by the C2 System.

3 Normative References

The following normative documents contain provisions which, through reference in this text, constitute provisions of this specification. For dated references, subsequent amendments to, or revisions of, any of these publications do not apply.

- OARIS(formal/2016-03-02)
- DDS (formal/2015-04-10)
- IDL (formal/2018/01/05)
- EVOT (formal/2008-08-01)
- Network Time Protocol (www.ntp.org)
- Precision Time Protocol (IEEE 1588 http://www.ieee1588.com)

4 Terms and definitions

For the purposes of this specification, the following terms and definitions apply.

- AB (Architecture Board)
- API (Application Programming Interface)
- BC (Business Committee)
- BCQ (Business Committee Questionnaire)
- BoD (Board of Directors)
- CCM (CORBA Component Model)
- CMS (Combat Management System)
- CORBA (Common Object Request Broker Architecture)
- CWM (Common Warehouse Metamodel)
- DAIS (Data Acquisition from Industrial Systems)
- DDS (Data Distribution Service)
- EVOT (Enhanced View of Time)
- FTF (Finalization Task Force)
- GLONASS (Global Navigation Satellite System)
- GPS (Global Positioning System)
- IDL (Interface Definition Language)
- IFF (Interrogation, Friend or Foe)
- IIOP (Internet Inter-Orb Protocol)
- IPR (Intellectual Property Right)
- ISO (International Organization for Standardization)
- LOI (Letter of Intent)
- LORAN (Long Range Navigation)
- MDA (Model Driven Architecture)
- METOC (Meteorological and Oceanographic)
- MOF (Meta Object Facility)
- MQS (MQSeries)
- NNSI (Naval Navigation System Interface)
- NS (Naming Service)
- OARIS (Open Architecture Radar Interface Standard)
- ODF (Open Document Format)
- OMG (Object Management Group)
- PIM (Platform Independent Model)
- PSM (Platform Specific Model)

• P&P (Policies and Procedures of the OMG Technical Process)

• RFC (Request For Call)

• RFP (Request For Proposal)

• RTF (Revision Task Force)

SLAM (Simultaneous Localization and Mapping)

• SOA (Service Oriented Architecture)

• SoaML (Service oriented architecture Modeling Language)

• SOLAS (Safety Of Life At Sea)

• TC (Technology Committee)

• TF (Task Force)

• UML (Unified Modeling Language)

• XMI (XML Metadata Interchange)

• XML (eXtensible Markup Language)

5 Symbols

No special symbols are introduced in this specification.

6 Additional Information

6.1 Acknowledgements

The following companies submitted this specification:

BAE Systems

This page intentionally left blank.

7 Command and Control Interface for Navigation Systems

7.1 Introduction

The specification is captured as an Enterprise Architect (EA) UML version 2.1 model; this document being automatically generated as a report from the model.

The UML model is an extension of the OARIS model and follows the same hierarchical structure and naming conventions; this model also has dependencies on the Common Types package defined by the OARIS model (as shown in Figure 7-1) as it reuses classes defined there. The classes re-used from the OARIS specification are shown on the class diagrams for the Domain Model. The general-purpose error handling service classes defined by OARIS are also re-used.

The C2INav model follows the OARIS model organization: there is a UML PIM data model (Navigation_Domain) under the Domain_Model package and a UML PIM for services and interfaces (Navigation_Services) under the Service_Interfaces package. The data model is organized by primary concerns for navigation information, for instance attitude or orientation versus absolute location in the environment, and also models the means of controlling reporting by a navigation system; a common abstraction for reporting is also modelled. The services and their interfaces model the means for a navigation system to report its data and a C2 system to control the characteristics of the navigation system's reporting.

Additionally, OARIS service interfaces defined for the Provide Subsystem Identification and Manage Subsystem Parameters use cases can be used by C2 Systems to discover and configure a Navigation System. (E.g. choose to listen to a specific Navigation System having been informed of its latency and granularity characteristics).

C2INav follows OARIS modelling nomenclature whereby there are interfaces conceptually representing a CMS and a Subsystem for each use case. For C2INav, CMS should be read as representative of C2 Systems in general and Subsystem as being specifically a Navigation System.

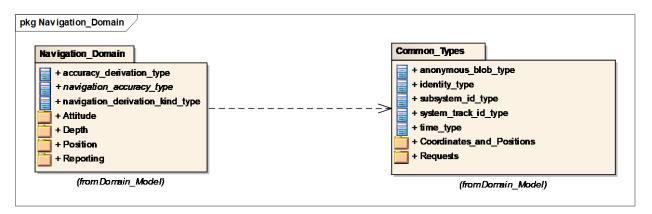


Figure 7-1: Navigation (Package diagram)

7.2 Navigation_Domain

Parent Package: Domain Model

This package contains the Domain Models for the Navigation services. It is organised according to functionality: i.e. the modelling of attitude (the orientation and offset of the platform relative to its reported position), the platform's position (including velocity and acceleration), the depth of water the platform may be in and the reporting of this information.

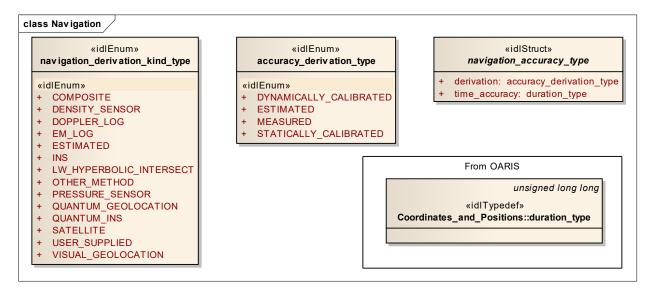


Figure 7-2: Navigation (Logical diagram)

7.2.1 accuracy_derivation_type

Type: IDLEnum

Package: Navigation_Domain

The set of methods describing the provenance of the accuracy values

Table 7-1: Attributes of IDLEnum accuracy_derivation_type

Attribute	Notes
«idlEnum» DYNAMICALLY_CALIBRATED	The accuracy values have been calibrated using real data
	to derive accuracy values for particular instruments
	given particular environmental conditions - i.e. accuracy
	values will in general vary over time for the same set of
	instruments.
«idlEnum» ESTIMATED	The values have been set using engineering judgement.
«idlEnum» MEASURED	The accuracy values have been measured using some
	dynamic process that is able to estimate the current
	performance of the instruments in use.
«idlEnum» STATICALLY_CALIBRATED	The accuracy values have been calibrated using real data
	to derive fixed accuracy values for particular
	instruments.

7.2.2 navigation_accuracy_type

Type: IDLStruct

Package: Navigation_Domain

A base type for classes that report the accuracy of navigational measurements

Table 7-2: Attributes of IDLStruct navigation_accuracy_type

Attribute	Notes
derivation accuracy_derivation_type	The provenance or method by which the accuracy values
	have been derived.
time_accuracy duration_type	The accuracy (represented as one standard deviation) of
_	the time value.

7.2.3 navigation_derivation_kind_type

Type: IDLEnum

Package: Navigation Domain

This is the set of instrument types and other means by which navigation information can be derived.

Table 7-3: Attributes of IDLEnum navigation_derivation_kind_type

Attribute	Notes
«idlEnum» COMPOSITE	Information derived by fusing data from more than one
	of these types of derivation source.
«idlEnum» DENSITY_SENSOR	Information derived from an instrument that measures
	the (subsurface) sea or air density to estimate depth or
	altitude.
«idlEnum» DOPPLER_LOG	Information derived from an instrument that exploits the
	Doppler effect to measure speed relative to the
	immediate environment, particularly water.
«idlEnum» EM_LOG	Information derived from an instrument that exploits the
	electromagnetic dynamo effect (conductor moving
	through an electromagnetic field produces a proportional
	voltage) to measure speed relative to the immediate
'HE ECTIMATED	environment, particularly water.
«idlEnum» ESTIMATED	Information is estimated from previously measured
«idlEnum» INS	values (e.g. dead reckoning). Information derived from instruments based on an
«Idienum» INS	Inertial Navigation System (e.g. Gyroscopes and
widtenson I.W. HVDEDDOLIC INTERSECT	Accelerometers).
«idlEnum» LW_HYPERBOLIC_INTERSECT	Navigation based on the intersection of hyperbolic curves derived from long wave radio signals from
	known ground stations with repeaters - e.g. LORAN B
	and C.
«idlEnum» OTHER_METHOD	Information has been derived using some other
«IdiElidili» OTHER_METHOD	technology.
«idlEnum» PRESSURE_SENSOR	Information derived from an instrument that measures
«Idienum» FRESSURE_SENSUR	the (subsurface) sea or air pressure to estimate depth or
	altitude.
«idlEnum» QUANTUM GEOLOCATION	Information derived by sensing the Earth's gravitational
(and/or magnetic field and/or their gradients using single
	particle systems that exploit quantum effects.
«idlEnum» QUANTUM INS	Information derived from instruments based on an
_	Inertial Navigation System that measures acceleration
	using single particle systems that exploit quantum
	techniques.
«idlEnum» SATELLITE	Information derived from a satellite-based navigation
	system (e.g. GPS and GLONASS).
«idlEnum» USER_SUPPLIED	Information has been supplied by the user (e.g. manual
	entry from a non-integrated system).
«idlEnum» VISUAL_GEOLOCATION	Information derived by sensing the external environment
	and resolving position and orientation with reference to
	external data such as charts (e.g. SLAM techniques).

7.2.4 Attitude

Parent Package: Navigation Domain

This package contains classes to model the attitude of the platform. That is the orientation and offset of the platform relative to its reported position. This package provides a data model for services that relate to microscale precision, supporting precise location and orientation of an individual component of the platform.

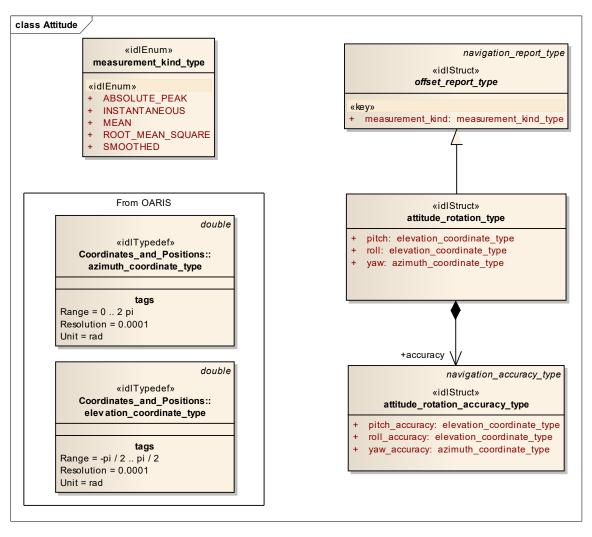


Figure 7-3: Attitude (Logical diagram)

7.2.4.1 attitude_rotation_accuracy_type

Type: IDLStruct navigation_accuracy_type

Package: Attitude

This class encapsulates the error estimates associated with the platform's rotational attitude values. Accuracies are reported as one standard deviation.

Table 7-4 : Attributes of IDLStruct attitude_rotation_accuracy_type

Attribute	Notes
<pre>pitch_accuracy elevation_coordinate_type</pre>	The accuracy of the pitch value to one standard
	deviation.
roll_accuracy elevation_coordinate_type	The accuracy of the roll value to one standard deviation.
yaw_accuracy azimuth coordinate type	The accuracy of the yaw value to one standard
	deviation.

7.2.4.2 attitude_rotation_type

Type: IDLStruct offset_report_type

Package: Attitude

This class encapsulates the instantaneous rotation of the platform from its nominal, at-rest orientation Non-normative: typically, due to the variable motion of the environment - sea, air, etc. - through which it is travelling.

Table 7-5: Attributes of IDLStruct attitude_rotation_type

Attribute	Notes
pitch elevation coordinate type	The pitch of the platform, relative to its platform
	reference point in a vertical plane. It is the clockwise
	angle of rotation around the lateral axis (towards
	starboard/right) through the center of rotation.
	For sea systems, the angle from horizontal to the bow;
	for air systems, the angle from horizontal to the nose;
	for land systems, the angle from horizontal to the front.
roll elevation_coordinate_type	The roll of the platform, relative to its platform
	reference point in a vertical plane. It is the angle of
	rotation about the longitudinal axis through the center of
	rotation (front-to-back).
	The roll angle is defined as that of the at-rest horizontal
	through the platform's reference on the starboard side for
	sea and air systems and on the right (forward facing) for
	land systems.
yaw azimuth_coordinate_type	The yaw of the platform, relative to its platform
	reference point in a horizontal plane. It is the angle of
	rotation about the vertical axis through the center of
	rotation (top-to-bottom) relative to the platform's
	course.
	For sea systems, the angle to the bow;
	for air systems, the angle to the nose;
	for land systems, the angle to the front.

7.2.4.3 measurement_kind_type

Type: IDLEnum Package: Attitude

The kind of measurement relating to the statistical process applied to the quantities in question over time.

Table 7-6: Attributes of IDLEnum measurement_kind_type

Attribute	Notes
«idlEnum» ABSOLUTE_PEAK	The maximum of the absolute value of the raw
	measurements over a complete cycle (a complete cycle
	is defined as the interval between local maxima).
«idlEnum» INSTANTANEOUS	The raw measurement at the stated time
«idlEnum» MEAN	The arithmetic mean (average) of the raw measurements
	over a complete cycle (a complete cycle is defined as the
	interval between local maxima).
«idlEnum» ROOT_MEAN_SQUARE	The root mean square average of the raw measurements
	over a complete cycle (a complete cycle is defined as the
	interval between local maxima).
«idlEnum» SMOOTHED	The system's best estimate for the current value of the
	quantities based on recent raw measurements.

7.2.4.4 offset_report_type

Type: IDLStruct navigation_report_type

Package: Attitude

This is the base type for the reporting of all information that is an offset from the platform's mean reported motion and it's at-rest orientation; hence this includes attitude information. These reports are keyed on the statistical kind of measurement, enabling different views of cyclical motion to be reported.

Table 7-7: Attributes of IDLStruct offset_report_type

Attribute	Notes
«key» measurement_kind measurement_kind type	The kind of measurement being reported.

7.2.4.5 Attitude.Ext

Parent Package: Attitude

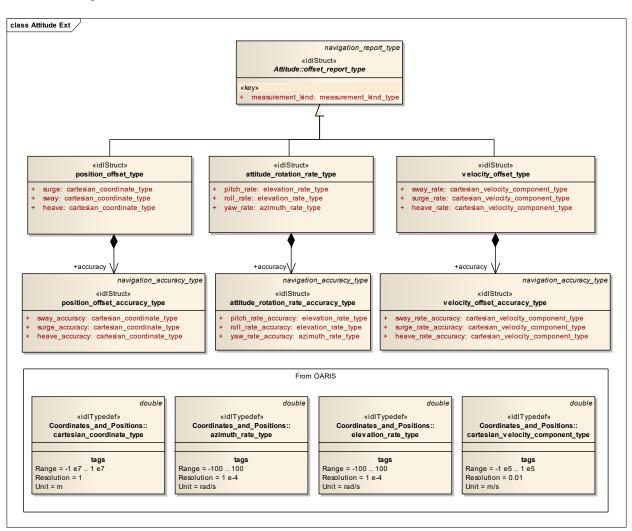


Figure 7-4 Attitude Ext (Logical diagram)

7.2.4.5.1 attitude_rotation_rate_accuracy_type

Type: IDLStruct navigation accuracy type

Package: Ext

This class encapsulates the error estimates associated with the platform's rotational attitude rate values. Accuracies are reported as one standard deviation.

Table 7-8: Attributes of IDLStruct attitude_rotation_rate_accuracy_type

Attribute	Notes
<pre>pitch_rate_accuracy elevation_rate_type</pre>	The accuracy of the pitch rate value to one standard
	deviation.
roll_rate_accuracy elevation_rate_type	The accuracy of the roll rate value to one standard
	deviation.
yaw_rate_accuracy azimuth_rate_type	The accuracy of the yaw rate value to one standard
	deviation.

7.2.4.5.2 attitude_rotation_rate_type

Type: IDLStruct offset_report_type

Package: Ext

This class encapsulates the instantaneous rate of rotation of the platform (relative to the Earth).

Table 7-9: Attributes of IDLStruct attitude_rotation_rate_type

Attribute	Notes
pitch_rate elevation_rate_type	The pitch rate of the platform, relative to its platform
	reference point in a vertical plane. It is the rate of
	change of angle of rotation around the lateral axis
	(towards starboard/right) through the center of rotation.
	For sea systems, the angle to the bow;
	for air systems, the angle to the nose;
	for land systems, the angle to the front.
roll_rate elevation_rate_type	The roll rate of the platform, relative to its platform
	reference point in a vertical plane. It is the rate of
	change of the angle of rotation about the longitudinal
	axis through the center of rotation (front-to-back).
	The roll angle is defined as that of the at-rest horizontal
	through the platform's reference on the starboard side for
	sea and air systems and on the right (forward facing) for
	land systems.
yaw_rate azimuth_rate_type	The yaw rate of the platform, relative to its platform
	reference point in a horizontal plane. It is the rate of
	change of the angle of rotation about the vertical axis
	through the center of rotation (top-to-bottom) relative to
	the platform's course.
	For sea systems, the angle to the bow;
	for air systems, the angle to the nose;
	for land systems, the angle to the front.

7.2.4.5.3 position_offset_accuracy_type

Type: IDLStruct navigation_accuracy_type

Package: Ext

This class encapsulates the error estimates associated with the platform's attitude offset values. Accuracies are reported as one standard deviation.

Table 7-10: Attributes of IDLStruct position_offset_accuracy_type

Attribute	Notes
<pre>sway_accuracy cartesian_coordinate_type</pre>	The accuracy of the lateral value to one standard
	deviation.
surge_accuracy cartesian coordinate_type	The accuracy of the longitudinal value to one standard
	deviation.
heave_accuracy cartesian coordinate type	The accuracy of the vertical value to one standard
	deviation.

7.2.4.5.4 position_offset_type

Type: IDLStruct offset_report_type

Package: Ext

This class encapsulates the instantaneous offset of the platform from its mean reported motion.

Non-normative: typically, due to the variable motion of the environment - sea, air, etc. - through which it is travelling.

Table 7-11: Attributes of IDLStruct position_offset_type

Attribute	Notes
sway cartesian_coordinate_type	The instantaneous offset from mean motion on the
	lateral horizontal axis through the platform reference
	point.
	For sea and air systems port-starboard - starboard
	positive
	For land systems side-to-side - right positive when
	facing forwards.
<pre>surge cartesian_coordinate_type</pre>	The instantaneous offset from mean motion on the
	longitudinal horizontal axis through the platform
	reference point.
	For sea systems stern-bow - bow positive
	For air systems tail-nose - nose positive
	For land systems back-to-front - front positive.
heave cartesian_coordinate_type	The instantaneous offset from mean motion on the
	vertical axis through the platform reference point.
	For sea systems keel-mast - mast positive
	For air and land systems bottom-to-top - top positive.

7.2.4.5.5 velocity_offset_accuracy_type

Type: IDLStruct navigation_accuracy_type

Package: Ext

This class encapsulates the error estimates associated with the platform's attitude offset rate values. Accuracies are reported as one standard deviation.

Table 7-12: Attributes of IDLStruct velocity_offset_accuracy_type

Attribute	Notes
sway_rate_accuracy	The accuracy of the lateral rate value to one standard
cartesian_velocity_component_type	deviation.
surge_rate_accuracy	The accuracy of the longitudinal rate value to one
cartesian velocity component type	standard deviation.
heave_rate_accuracy	The accuracy of the vertical rate value to one standard
cartesian velocity component type	deviation.

7.2.4.5.6 velocity_offset_type

Type: IDLStruct offset_report_type

Package: Ext

This class encapsulates the instantaneous rate of change of the offset of the platform from its mean reported motion.

Table 7-13: Attributes of IDLStruct velocity_offset_type

Attribute	Notes
sway_rate cartesian_velocity_component_type	The instantaneous rate of change of the offset from
	mean motion on the lateral horizontal axis through the
	platform reference point.
	For sea and air systems port-starboard - starboard
	positive.
	For land systems side-to-side - right positive when
	facing forwards.
<pre>surge_rate cartesian_velocity_component_type</pre>	The instantaneous rate of change of the offset from
	mean motion on the longitudinal horizontal axis through
	the platform reference point.
	For sea systems stern-bow - bow positive.
	For air systems tail-nose - nose positive.
	For land systems back-to-front - front positive.
heave_rate cartesian_velocity_component_type	The instantaneous rate of change of the offset from
	mean motion on the vertical axis through the platform
	reference point.
	For sea systems keel-mast - mast positive.
	For air and land systems bottom-to-top - top positive.

7.2.5 **Depth**

Parent Package: Navigation Domain

This package contains classes to model of the depth of water the platform may be in.

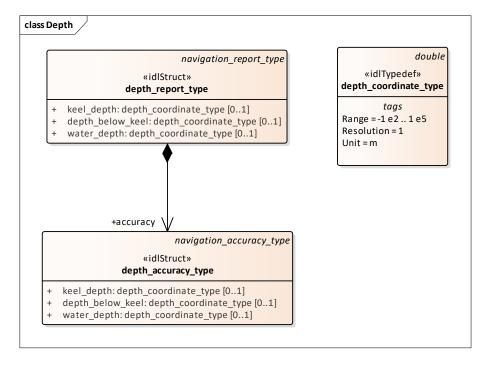


Figure 7-5 Depth (Logical diagram)

7.2.5.1 depth_coordinate_type

Type: IDLTypeDef double

Package: Depth

Measured positive down in meters. c.f. altitude coordinate type in OARIS Common Types package.

Range = -1 e2 .. 1 e5

Resolution = 1 Unit = m

7.2.5.2 depth_report_type

Type: IDLStruct Package: Depth

Used by waterborne craft to report depth information.

Table 7-14: Attributes of IDLStruct depth_report_type

Attribute	Notes
depth_below_keel depth_coordinate_type [01]	The depth of the bed below the keel.
keel_depth depth_coordinate_type [01]	The depth of the keel below the surface of the water.
water_depth depth_coordinate_type [01]	The depth of the bed below the water's surface.

7.2.5.3 depth_accuracy_type

Type: IDLStruct Package: Depth

The accuracy of the platform's depth report

Table 7-15: Attributes of IDLStruct depth_accuracy_type

Attribute	Notes
depth_below_keel depth_coordinate_type [01]	The accuracy of the depth below keel measurement.
keel depth depth coordinate type [01]	The accuracy of the keel depth measurement.
water_depth depth_coordinate_type [01]	The accuracy of the water depth measurement.

7.2.6 Position

Parent Package: Navigation Domain

This package contains classes to model the platform's position including height/depth/altitude, velocity, and acceleration. This package provides a data model for services that relate to macro-scale precision, supporting the location and motion of the platform as a point entity within its environment.

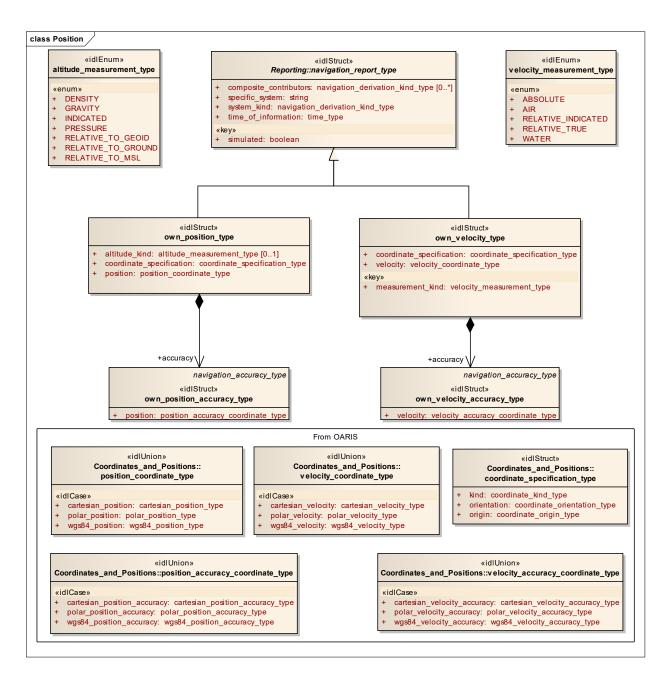


Figure 7-6: Position (Logical diagram)

7.2.6.1 altitude_measurement_type

Type: IDLEnum Package: Position

This class indicates the semantics of the height attribute. It describes how the reported height (or depth) has been derived.

Table 7-16: Attributes of IDLEnum altitude_measurement_type

Attribute	Notes
«enum» DENSITY	It is reporting a measurement based on local density (of
	air or water).
«enum» GRAVITY	It is reporting a measurement based on local gravity.
«enum» INDICATED	As reported by the platform's own altimeter (or depth
	sensor). Typically, but not necessarily this is pressure
	related. The precise option rather than this one should be
	reported if known.
«enum» PRESSURE	It is derived from a pressure sensor.
«enum» RELATIVE_TO_GEOID	It is reporting a measurement made relative to the
	GEOID (WGS84) - e.g. using a satellite navigation
	system.
«enum» RELATIVE_TO_GROUND	The distance to the ground below (or above for
	underground systems) is being measured and reported.
«enum» RELATIVE_TO_MSL	It is reporting a measurement made relative to mean sea
	level.

7.2.6.2 own_position_accuracy_type

Type: IDLStruct navigation_accuracy_type

Package: Position

The accuracy of the platform's own position report.

Table 7-17: Attributes of IDLStruct own_position_accuracy_type

Attribute	Notes
position position_accuracy_coordinate_type	The accuracy of the reported position in the chosen
	coordinate system for reporting. This should be the same
	choice as for the position itself.

7.2.6.3 own_position_type

Type: IDLStruct navigation_report_type

Package: Position

The platform's own position report.

Table 7-18: Attributes of IDLStruct own_position_type

Attribute	Notes
altitude_kind altitude_measurement_type [01]	Describes the semantics of the position's altitude
	attribute. Optional: omit only if altitude is not reported.
coordinate_specification	The specification of the coordinate system used for
coordinate_specification_type	reporting own position and its accuracy. In most use
	cases Cartesian or WGS84, Earth Referenced choices
	are expected; in some use cases other choices for
	reporting relative to some known datum could be used.
<pre>position position_coordinate_type</pre>	The position of the reporting platform in the chosen
	coordinate system for reporting.

7.2.6.4 own_velocity_accuracy_type

Type: IDLStruct navigation_accuracy_type

Package: Position

The accuracy of the platform's own velocity report.

Table 7-19: Attributes of IDLStruct own_velocity_accuracy_type

Attribute	Notes
velocity velocity_accuracy_coordinate_type	The accuracy of the reporting platform's velocity with
	reference to the coordinate system used for reporting

7.2.6.5 own_velocity_type

Type: IDLStruct navigation_report_type

Package: Position

The platform's own velocity report.

Table 7-20: Attributes of IDLStruct own_velocity_type

Attribute	Notes
coordinate_specification	The specification of the coordinate system used for
coordinate_specification_type	reporting own velocity and its accuracy. In most use
	cases Cartesian or WGS84, Earth Referenced choices
	are expected; in some use cases other choices for
	reporting relative to some known datum could be used.
«key» measurement_kind velocity measurement type	The definition of the velocity being measured.
velocity velocity_coordinate_type	The velocity of the reporting platform with reference to
	the chosen coordinate system for reporting.

7.2.6.6 velocity_measurement_type

Type: IDLEnum Package: Position

This class defines what it is that is having its velocity measured.

Table 7-21: Attributes of IDLEnum velocity_measurement_type

Attribute	Notes
«enum» ABSOLUTE	The measurement is of absolute velocity (i.e. relative to
	the Earth).
«enum» AIR	The measurement is of the air in the local environment
	itself (i.e. the wind speed). This is only to be reported as
	a true value; i.e. it is not be based on a pressure-based
	'indicated' sensor reading for relative air speed that isn't
	corrected for density.
«enum» RELATIVE_INDICATED	The measurement is of velocity relative to the
	environment (i.e. water or air) using an indirect
	approximation such as air pressure.
«enum» RELATIVE_TRUE	The measurement is of velocity relative to the
	environment (i.e. water or air) using a method that is not
	subject to systematic approximation error as is the case
	with 'Indicated Air Speed' as measured by a pressure
	sensor.

Attribute	Notes
«enum» WATER	The measurement is of the water current in the local
	environment itself (i.e. the movement of the water).

7.2.6.7 Position.Ext

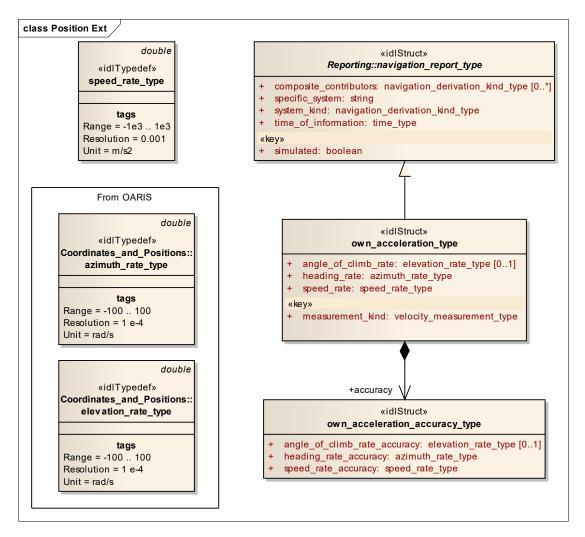


Figure 7-7: Position Ext (Logical diagram)

7.2.6.7.1 own_acceleration_accuracy_type

Type: IDLStruct Package: Ext

The accuracy of the platform's own acceleration report.

Table 7-22: Attributes of IDLStruct own_acceleration_accuracy_type

Attribute	Notes
<pre>angle_of_climb_rate_accuracy elevation_rate_type</pre>	The accuracy of the angle of climb rate - 1 standard
[01]	deviation.
heading_rate_accuracy azimuth_rate_type	The accuracy of the heading rate - 1 standard deviation.
<pre>speed_rate_accuracy speed_rate_type</pre>	The accuracy of the speed rate - 1 standard deviation.

7.2.6.7.2 own_acceleration_type

Type: IDLStruct navigation_report_type

Package: Ext

The platform's reporting of its change in velocity

Table 7-23: Attributes of IDLStruct own_acceleration_type

Attribute	Notes	
<pre>angle_of_climb_rate elevation_rate_type [01]</pre>	The rate at which the angle of climb is changing.	
heading_rate azimuth_rate_type	The rate at which the heading is changing.	
«key» measurement_kind velocity_measurement_type	The definition of the acceleration (change in velocity)	
	being measured.	
<pre>speed_rate speed_rate_type</pre>	The rate at which the speed is changing.	

7.2.6.7.3 speed_rate_type

Type: IDLTypeDef double

Package: Ext

The rate of change of speed in meters per second-squared

Range = -1e3 .. 1e3 Resolution = 0.001 Unit = m/s2

7.2.7 Reporting

Parent Package: Navigation_Domain

This package contains classes that provide a common abstraction for the reporting of navigation information.

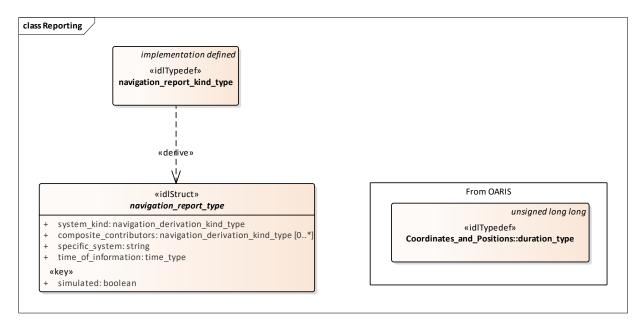


Figure 7-8: Reporting (Logical diagram)

7.2.7.1 navigation_report_kind_type

Type: IDLTypeDef implementation defined

Package: Reporting

This class is used in service selection to specify the type of navigation report being requested. Its implementation is determined by the PSM mapping.

7.2.7.2 navigation_report_type

Type: IDLStruct Package: Reporting

A base type for classes that report navigational measurements

Table 7-24: Attributes of IDLStruct navigation_report_type

Attribute	Notes
composite_contributors	An optional set of contributing sensor kinds that have
navigation_derivation_kind_type [0*]	been used to derive the report. This set is defined when
	the system_kind is COMPOSITE.
«key» simulated boolean	Whether the information has been simulated - e.g. for
	operator training.
specific_system string	The specific system employed - e.g. GPS, LORAN-B
system_kind navigation_derivation_kind_type	The generic type of navigation system used.
time_of_information time_type	The time for which the report values are valid.

7.2.7.3 Reporting.Ext

Parent Package: Reporting

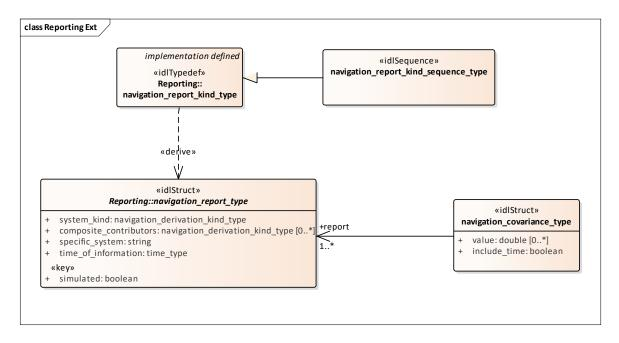


Figure 7-9: Reporting Ext (Logical diagram)

7.2.7.3.1 navigation_covariance_type

Type: IDLStruct Package: Ext

This class encapsulates the covariance between the measurements in one or more navigation_report_instances. The rows and columns of the triangular covariance matrix relate to the (3) quantities from the first instance, optionally the (3) quantities from each of the further instances and finally, optionally, time.

This, for instance allows the covariance between rotational attitude and position to be represented or the covariance between rotational attitude, position, all their rates of change and time.

Table 7-25: Attributes of IDLStruct navigation_covariance_type

Attribute	Notes
include_time boolean	Whether time is included in the covariance - it is always
	represented in the last row and column.
value double [0*]	The content of the triangular covariance matrix omitting
	symmetric (duplicate) values. Valid lengths are
	sum(n=1*; 3n) and $sum(n=1*; 3n+1)$. The sequence
	starts 6, 10, 21, 28, 45,

7.2.7.3.2 navigation report kind sequence type

Type: IDLSequence navigation_report_kind_type

Package: Ext

A sequence of navigation report kinds. It is expected that this class will map to implementation specific mechanisms in PSMs.

7.2.8 Reporting

Parent Package: Navigation_Domain

This package contains classes that encapsulate the information that can parameterize the reporting of navigation information.

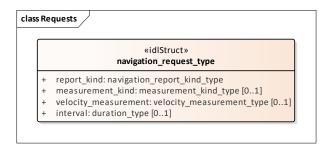


Figure 7-10: Requests (Logical diagram)

7.2.8.1 navigation_request_type

Type: IDLStruct Package: Reporting

This class is used to construct requests for data to a navigation system and also to cancel such requests. When used to cancel requests the interval should be omitted by the C2 System and ignored by the Navigation System.

Table 7-26: Attributes of IDLStruct navigation_request_type

Attribute	Notes
interval duration_type [01]	The nominal interval between reports being requested.
	Omit to request at the default rate for the navigation
	system.
measurement_kind measurement_kind_type [01]	The kind of statistical reporting of the measurements
	being requested. Omit to request all measurement kinds
	supported by the navigation system.

Attribute	Notes
report_kind navigation_report_kind_type	The type of data to be reported in response to the
	request.
velocity_measurement velocity_measurement_type	The type of velocity measurement requested. This is
[01]	only valid if the report kind indicates velocity. Omit to
	request all velocity measurements supported by the
	navigation system.

7.3 Navigation_Services

Parent Package: Service_Interfaces

The Navigation Services define the methods for a Navigation System to report its data to a C2 System and for a C2 System to control the rate and content of the data reported by a Navigation System. The usage of these services is presented in a series of sequence diagrams aligned with this specification's conformance points from section **Error! Reference source not found.**; basic flows describe normal operation and alternative flows describe error handling.

Navigation_CMS and Navigation_Sub are the interfaces to be implemented by C2 (including CMS) and Navigation System components, respectively.

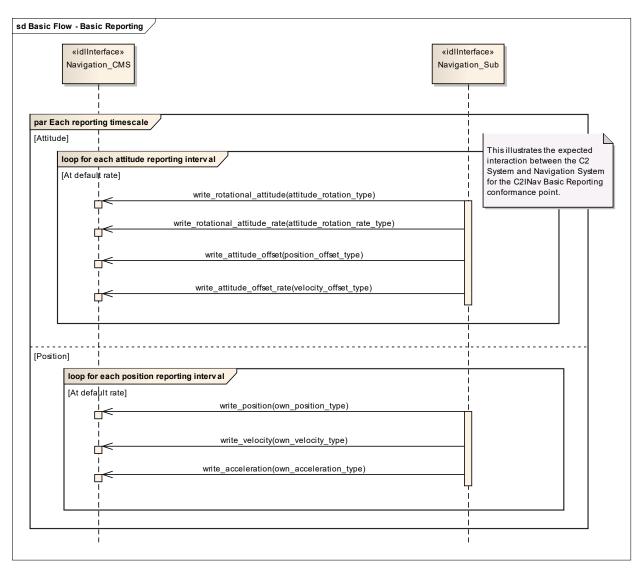


Figure 7-11: Basic Flow - Basic Reporting (Sequence diagram)

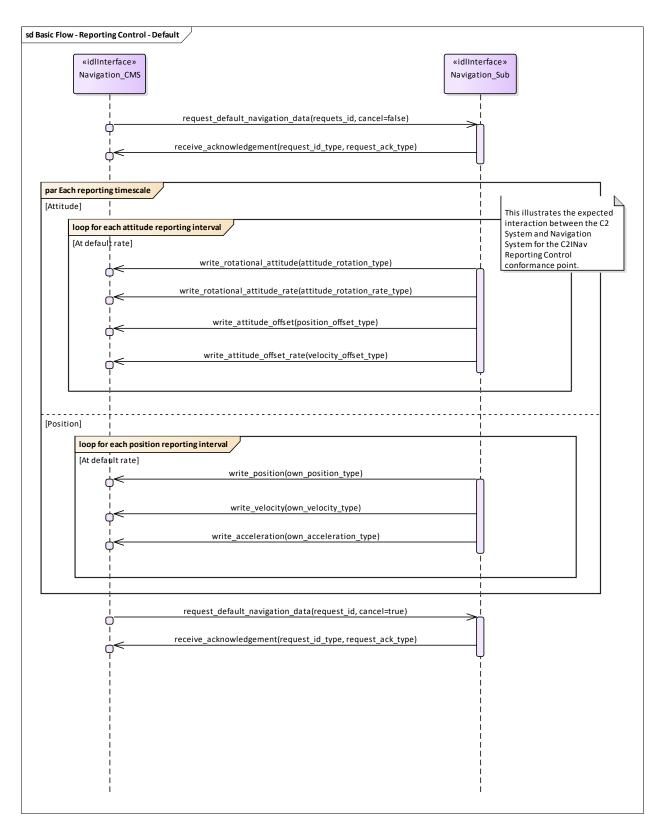


Figure 7-12: Basic Flow - Reporting Control - Default (Sequence diagram)

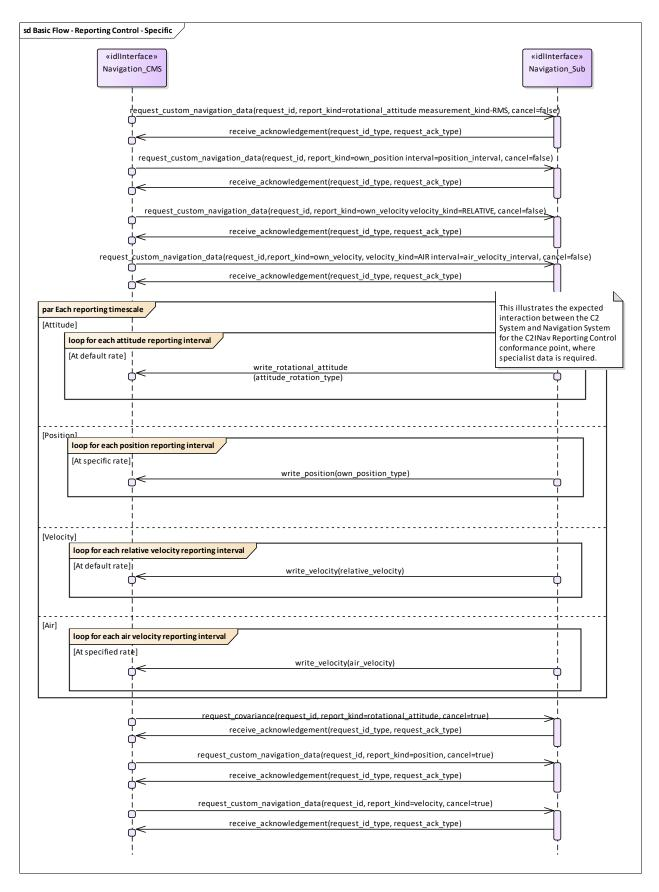


Figure 7-13: Basic Flow - Reporting Control - Specific (Sequence diagram)

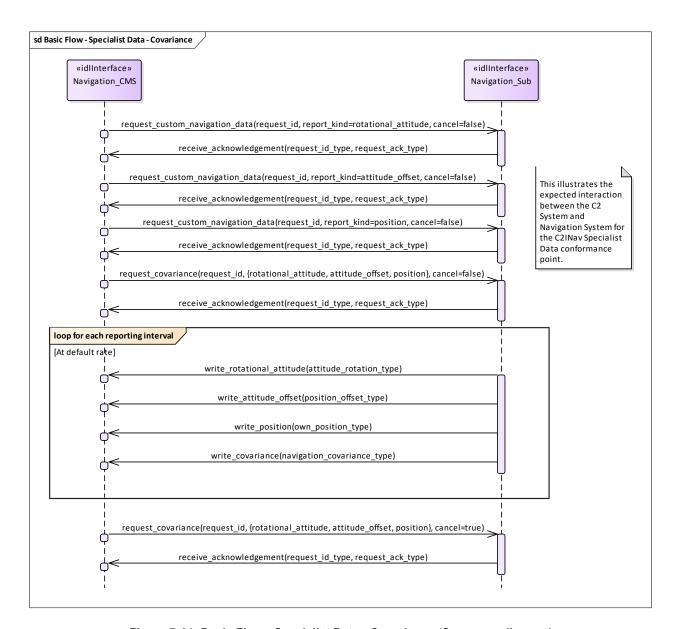


Figure 7-14: Basic Flow - Specialist Data - Covariance (Sequence diagram)

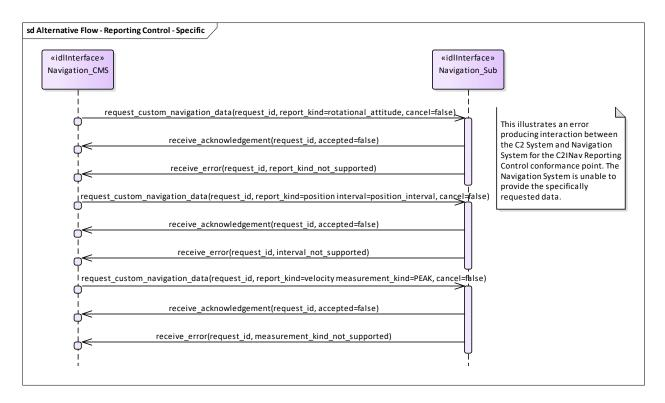


Figure 7-15: Alternative Flow - Reporting Control - Specific (Sequence diagram)

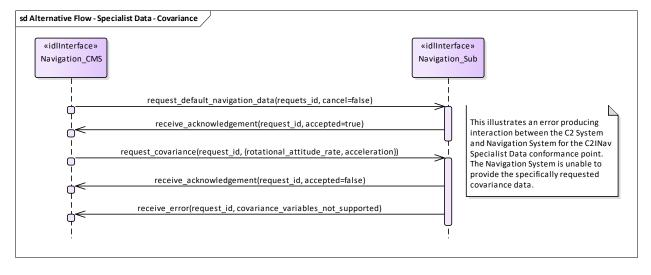


Figure 7-16: Alternative Flow - Specialist Data - Covariance (Sequence diagram)




Figure 7-17: Service Interface Navigation (Logical diagram)

7.3.1 Navigation_CMS

Type: IDLInterface common_use_case_interface

Package: Navigation_Services

The interface implemented by C2 components to consume C2INav services

Table 7-27: Methods of IDLInterface Navigation_CMS

Method	Notes	Parameters
write_acceleration()		own_acceleration_type acceleration
write_attitude_offset()		position_offset_type offset
write_attitude_offset_rate()		velocity_offset_type rate
write_covariance()	The reported covariance between the selected quantities.	navigation_covariance_type covariance
write_depth()		depth_report_type depth
write_position()		own_position_type position
write_rotational_attitude()		attitude_rotation_type rotation
write_rotational_attitude_rate()		attitude_rotation_rate_type rate
write_velocity()		own_velocity_type velocity

7.3.2 Navigation_Sub

Type: Package: **IDLInterface**

Navigation_Services

The interface implemented by a navigation system to provide C2INav services.

Table 7-28: Methods of IDLInterface Navigation_Sub

Method	Notes	Parameters
request_covariance()	Requests the covariance between a	request_id_type request_id
	chosen set of quantities to be	navigation_report_kind_sequence_ty
	reported. The covariance is to be	pe report_kinds
	reported at the fastest reporting rate	boolean cancel
	of the chosen quantities. Can also	
	cancel requests to the navigation	
	system to send the particular	
	covariance information.	
request_default_navigation_data()	Request the navigation system to	request_id_type request_id
	send all its available navigational	boolean cancel
	information at the navigation	
	system's default rate for the data.	
	Where the reported data can have	
	different statistical representations	
	(measurement kinds) all forms	
	supported by the navigation	
	subsystem are reported at the	
	navigation system's default rate for	
	that measurement and report kind.	
	Can also cancel requests to the	
	navigation system to send any of its	
	available navigational information.	
request_custom_navigation_data()	Request the navigation system to	request_id_type request_id
	send a particular kind of navigation	navigation_request_type request
	report with specified measurement	boolean cancel
	types at a configurable interval. If	
	the data is already being reported	
	then this request updates the interval	
	at which it is reported (or sets it to	
	the navigation system's default rate);	
	it does not act cumulatively on	
	existing data reporting. Can also	
	cancel requests to the navigation	
	system to send any of its available	
	navigational information.	

8 Domain Model Platform-Specific Models

8.1 DDS PSM

The DDS Data Model PSM defines a set of IDL files for the Data Model packages defined by the PIM. Topic types (i.e. IDL structs with keys) are defined for those IDL struct stereotyped classes that classify a single parameter on an interface method. This avoids redundant indirection. Comments are added to the IDL files to reflect the mapping rules below.

IDL types referred to by this PSM but defined by OARIS are to be found in the DDS PSM files for the OARIS specification. This specification depends upon Common_Types.idl, Coordinates_and_Positions.idl and TimeBase.idl.

The detailed rules for the MDA code generation from the Data Model PIM to the DDS PSM IDL are as follows:

- The PIM attributes are mapped to IDL attributes.
- Optional attributes are mapped to a union type with a single member present when the exists case attribute is true.
- Collections in the PIM are mapped to IDL sequences.
- Specialization / Generalization PIM relationships are mapped to in-lined base type attributes.
- Navigable association to topic instance types are mapped to a key value, or set of values defined by a struct, where
 there are multiple keys. Where the association is to a generalization a union of the possible key types of the
 specializations is used. Unions and supporting enumerations are defined irrespective of the existence of associations
 to use them. One-to-many associations map to a bounded sequence of such values.

8.2 GraphQL PSM

The GraphQL (see https://graphql.org/) Data Model PSM defines a set of schema files for the Data Model packages defined by the PIM.

The detailed rules for the MDA code generation from the Data Model PIM to the DDS PSM IDL are as follows:

- The PIM attributes are mapped to GraphQL type attributes.
- Mandatory attributes are mapped to a mandatory GraphQL attributes with an exclamation mark '!'.
- Optional attributes are mapped to an optional GraphQL attributes without an exclamation mark.
- Collections in the PIM are mapped to GraphQL sequences.
- Specialization / Generalization PIM relationships are mapped to in-lined base type attributes.

This page intentionally left blank.

9 Service Model Platform-Specific Models

9.1 DDS PSM

The DDS Services PSM defines IDL files for each package defined in the Services PIM. For each method on each interface class an IDL struct for a DDS topic named for the method is generated; each parameter is mapped to an attribute of the IDL struct. This is unless there is only one attribute (of IDL struct stereotype) in which case the topic type is defined in the Domain Model (i.e. it corresponds to the parameter's class). Note that the PIM only defines in parameters, there are no return parameters defined and all methods have at least one parameter.

The DDS PSM maps the request_all_navigation_data and request_navigation_data method to the DDS discovery, publish and subscribe functionality. Consequently, these methods are not explicitly defined by the DDS IDL.

9.2 GraphQL PSM

The GraphQL Services PSM defines a set of schema files files for each package defined in the Services PIM. For each method on each interface class a GraphQL GraphQL Query type is generated; each parameter is mapped to an attribute of the Query type.

The GraphQL PSM maps the request_all_navigation_data and request_navigation_data methods to the GraphQL subscription types.