

Languages, Countries, and Codes (LCC)

Version 1.42 Beta 2

OMG Document Number: formal/20-02-03ptc/21-11-31

Release Date: April 2020 November 2021

Standard document URL: http://www.omg.org/spec/LCC/1.42/

Normative Machine Consumable File(s):

LCC 1.42 RDF/XML-serialized OWL files:

https://www.omg.org/spec/LCC/2019020120211101/AboutLCC.rdf

https://www.omg.org/spec/LCC/AboutLCC.rdf

https://www.omg.org/spec/LCC/2019020120211101/1.24/AboutLCC-1.24.rdf

https://www.omg.org/spec/LCC/1.24/AboutLCC-1.24.rdf

https://www.omg.org/spec/LCC/2018020120211101/1.21/AboutLCC-1.1-Regions.rdf

https://www.omg.org/spec/LCC/1.21/AboutLCC-1.21-Regions.rdf

https://www.omg.org/spec/LCC/2019020120211101/Languages/AboutLanguages.rdf

https://www.omg.org/spec/LCC/Languages/AboutLanguages.rdf

https://www.omg.org/spec/LCC/2019020120211101/Languages/LanguageRepresentation.rdf

https://www.omg.org/spec/LCC/Languages/LanguageRepresentation.rdf

https://www.omg.org/spec/LCC/2019020120211101/Languages/ISO639-1-LanguageCodes.rdf

https://www.omg.org/spec/LCC/Languages/ISO639-1-LanguageCodes.rdf

https://www.omg.org/spec/LCC/2019020120211101/Languages/ISO639-2-LanguageCodes.rdf

https://www.omg.org/spec/LCC/Languages/ISO639-2-LanguageCodes.rdf

https://www.omg.org/spec/LCC/2019020120211101/Countries/AboutCountries.rdf

 $\underline{https://www.omg.org/spec/LCC/Countries/AboutCountries.rdf}$

https://www.omg.org/spec/LCC/2019020120211101/Countries/CountryRepresentation.rdf

https://www.omg.org/spec/LCC/Countries/CountryRepresentation.rdf

https://www.omg.org/spec/LCC/2019020120211101/Countries/ISO3166-1-CountryCodes.rdf

https://www.omg.org/spec/LCC/Countries/ISO3166-1-CountryCodes.rdf

https://www.omg.org/spec/LCC/20211101/Countries/ISO3166-1-CountryCodes-Adjunct.rdf

https://www.omg.org/spec/LCC/Countries/ISO3166-1-CountryCodes-Adjunct.rdf

 $\underline{https://www.omg.org/spec/LCC/\underline{2019020120211101}/Countries/ISO3166-2-SubdivisionCodes.rdf}$

https://www.omg.org/spec/LCC/Countries/ISO3166-2-SubdivisionCodes.rdf

https://www.omg.org/spec/LCC/20211101/Countries/ISO3166-2-SubdivisionCodes-Adjunct.rdf

https://www.omg.org/spec/LCC/Countries/ISO3166-2-SubdivisionCodes-Adjunct.rdf

https://www.omg.org/spec/LCC/2019020120211101/Countries/UN-M49-RegionCodes.rdf

https://www.omg.org/spec/LCC/Countries/UN-M49-RegionCodes.rdf

[editorial note: The lengthy listing of the normative OWL region codes has been is provided in Annex B, and in LCC 1.+2, these codes are only provided in the form of RDF/XML-serialized OWL, Turtle-serialized OWL, and ODM XMI... The LCC RTF has determined that they are not useful in UML tooling or in metamodel form as the number and nature of these files is unweildy for UML modeling purposes. They are retained as normative in RDF/XML, Turtle, and ODM XMI-for use in applications, however.]

LCC 1.2 Turtle-serialized OWL files:

https://www.omg.org/spec/LCC/20211101/AboutLCC.ttl

https://www.omg.org/spec/LCC/AboutLCC.ttl

https://www.omg.org/spec/LCC/20211101/1.2/AboutLCC-1.2.ttl

https://www.omg.org/spec/LCC/1.2/AboutLCC-1.2.ttl

https://www.omg.org/spec/LCC/20211101/1.2/AboutLCC-1.2-Regions.ttl

https://www.omg.org/spec/LCC/1.2/AboutLCC-1.2-Regions.ttl

 $\underline{https://www.omg.org/spec/LCC/20211101/Languages/AboutLanguages.ttl}$

https://www.omg.org/spec/LCC/Languages/AboutLanguages.ttl

https://www.omg.org/spec/LCC/20211101/Languages/LanguageRepresentation.ttl

 $\underline{https://www.omg.org/spec/LCC/Languages/LanguageRepresentation.ttl}$

 $\underline{https://www.omg.org/spec/LCC/20211101/Languages/ISO639-1-LanguageCodes.ttl}$

https://www.omg.org/spec/LCC/Languages/ISO639-1-LanguageCodes.ttl

https://www.omg.org/spec/LCC/20211101/Languages/ISO639-2-LanguageCodes.ttl

https://www.omg.org/spec/LCC/Languages/ISO639-2-LanguageCodes.ttl

https://www.omg.org/spec/LCC/20211101/Countries/AboutCountries.ttl

https://www.omg.org/spec/LCC/Countries/AboutCountries.ttl

https://www.omg.org/spec/LCC/20211101/Countries/CountryRepresentation.ttl

https://www.omg.org/spec/LCC/Countries/CountryRepresentation.ttl

https://www.omg.org/spec/LCC/20211101/Countries/ISO3166-1-CountryCodes.ttl

https://www.omg.org/spec/LCC/Countries/ISO3166-1-CountryCodes.ttl

https://www.omg.org/spec/LCC/20211101/Countries/ISO3166-1-CountryCodes-Adjunct.ttl

https://www.omg.org/spec/LCC/Countries/ISO3166-1-CountryCodes-Adjunct.ttl

https://www.omg.org/spec/LCC/20211101/Countries/ISO3166-2-SubdivisionCodes.ttl

https://www.omg.org/spec/LCC/Countries/ISO3166-2-SubdivisionCodes.ttl

https://www.omg.org/spec/LCC/20211101/Countries/ISO3166-2-SubdivisionCodes-Adjunct.ttl

https://www.omg.org/spec/LCC/Countries/ISO3166-2-SubdivisionCodes-Adjunct.ttl

https://www.omg.org/spec/LCC/20211101/Countries/UN-M49-RegionCodes.ttl

https://www.omg.org/spec/LCC/Countries/UN-M49-RegionCodes.ttl

LCC 1.1 ODM XMI files:

https://www.omg.org/spec/LCC/2019020120211101/Languages/LanguageRepresentation.xmi

https://www.omg.org/spec/LCC/Languages/LanguageRepresentation.xmi

https://www.omg.org/spec/LCC/2019020120211101/Languages/ISO639-1-LanguageCodes.xmi

https://www.omg.org/spec/LCC/Languages/ISO639-1-LanguageCodes.xmi

https://www.omg.org/spec/LCC/2019020120211101/Languages/ISO639-2-LanguageCodes.xmi

https://www.omg.org/spec/LCC/Languages/ISO639-2-LanguageCodes.xmi

https://www.omg.org/spec/LCC/2019020120211101/Countries/CountryRepresentation.xmi

https://www.omg.org/spec/LCC/Countries/CountryRepresentation.xmi

https://www.omg.org/spec/LCC/2019020120211101/Countries/ISO3166-1-CountryCodes.xmi

https://www.omg.org/spec/LCC/Countries/ISO3166-1-CountryCodes.xmi

https://www.omg.org/spec/LCC/2019020120211101/Countries/ISO3166-2-SubdivisionCodes.xmi

https://www.omg.org/spec/LCC/Countries/ISO3166-2-SubdivisionCodes.xmi

https://www.omg.org/spec/LCC/2019020120211101/Countries/UN-M49-RegionCodes.xmi

https://www.omg.org/spec/LCC/Countries/UN-M49-RegionCodes.xmi

LCC 1.1 ODM-compliant UML XMI files

https://www.omg.org/spec/LCC/2019020120211101/Languages/LanguageRepresentation.xml

https://www.omg.org/spec/LCC/Languages/LanguageRepresentation.xml

 $\underline{https://www.omg.org/spec/LCC/\underline{20190201}20211101/Languages/ISO639-1-LanguageCodes.xml}$

https://www.omg.org/spec/LCC/Languages/ISO639-1-LanguageCodes.xml

https://www.omg.org/spec/LCC/2019020120211101/Languages/ISO639-2-LanguageCodes.xml

 $\underline{https://www.omg.org/spec/LCC/Languages/ISO639-2-LanguageCodes.xml}$

https://www.omg.org/spec/LCC/2019020120211101/Countries/CountryRepresentation.xml

https://www.omg.org/spec/LCC/Countries/CountryRepresentation.xml

https://www.omg.org/spec/LCC/2019020120211101/Countries/ISO3166-1-CountryCodes.xml

https://www.omg.org/spec/LCC/Countries/ISO3166-1-CountryCodes.xml

https://www.omg.org/spec/LCC/2019020120211101/Countries/ISO3166-2-SubdivisionCodes.xml

https://www.omg.org/spec/LCC/Countries/ISO3166-2-SubdivisionCodes.xml

https://www.omg.org/spec/LCC/2019020120211101/Countries/UN-M49-RegionCodes.xml

https://www.omg.org/spec/LCC/Countries/UN-M49-RegionCodes.xml

Informative Machine consumable Files:

/Countries/ISO3166-2-SubdivisionCodes-Adjunct.rdf20190201/Countries/ISO3166-1-CountryCodes-

Adiunct.rdf

https://www.omg.org/spee/LCC/Countries/ISO3166-2-SubdivisionCodes-Adjunct.rdf

https://www.omg.org/spec/LCC/20190201https://www.omg.org/spec/LCC/Countries/ISO3166 1

CountryCodes-Adjunct.rdf

https://www.omg.org/spec/LCC/

The following additional informative files are used to automate the production of the normative OWL from the source files produced by ISO and UN. Detailed instructions for production are provided in Annex C.

https://www.omg.org/spec/LCC/2017080120211101/M49.sparql

https://www.omg.org/spec/LCC/M49.sparql

https://www.omg.org/spec/LCC/2017080120211101/ISO-3166-Countries.xsl

https://www.omg.org/spec/LCC/ISO-3166-Countries.xsl

https://www.omg.org/spec/LCC/2017080120211101/ISO-3166-Subdivisions.xsl

https://www.omg.org/spec/LCC/ISO-3166-Subdivisions.xsl

https://www.omg.org/spec/LCC/2017080120211101/M49-Format.xsl

https://www.omg.org/spec/LCC/M49-Format.xsl

https://www.omg.org/spec/LCC/2019020120211101/LCC-create-SameAs-countries.xsl

https://www.omg.org/spec/LCC/LCC-create-SameAs-countries.xsl

https://www.omg.org/spec/LCC/2019020120211101/LCC-create-SameAs-subdivisions.xsl

 $\underline{https://www.omg.org/spec/LCC/LCC-create-SameAs-subdivisions.xsl}$

See Annex B for the list of normative ISO 3166-2 region-specific machine-readable files.

Copyright © 2015-2019, Adaptive, Inc.

Copyright © 2020-2021, agnos.ai UK Ltd.

Copyright © 2015-201921, Thematix Partners LLC

Copyright © 2015-2017, Unisys

Copyright © 2015-20210, Object Management Group, Inc.

USE OF SPECIFICATION – TERMS, CONDITIONS & NOTICES

The material in this document details an Object Management Group specification in accordance with the terms, conditions and notices set forth below. This document does not represent a commitment to implement any portion of this specification in any company's products. The information contained in this document is subject to change without notice.

LICENSES

The companies listed above have granted to the Object Management Group, Inc. (OMG) a nonexclusive, royalty-free, paid up, worldwide license to copy and distribute this document and to modify this document and distribute copies of the modified version. Each of the copyright holders listed above has agreed that no person shall be deemed to have infringed the copyright in the included material of any such copyright holder by reason of having used the specification set forth herein or having conformed any computer software to the specification.

Subject to all of the terms and conditions below, the owners of the copyright in this specification hereby grant you a fully-paid up, non-exclusive, nontransferable, perpetual, worldwide license (without the right to sublicense), to use this specification to create and distribute software and special purpose specifications that are based upon this specification, and to use, copy, and distribute this specification as provided under the Copyright Act; provided that: (1) both the copyright notice identified above and this permission notice appear on any copies of this specification; (2) the use of the specifications is for informational purposes and will not be copied or posted on any network computer or broadcast in any media and will not be otherwise resold or transferred for commercial purposes; and (3) no modifications are made to this specification. This limited permission automatically terminates without notice if you breach any of these terms or conditions. Upon termination, you will destroy immediately any copies of the specifications in your possession or control.

PATENTS

The attention of adopters is directed to the possibility that compliance with or adoption of OMG specifications may require use of an invention covered by patent rights. OMG shall not be responsible for identifying patents for which a license may be required by any OMG specification, or for conducting legal inquiries into the legal validity or scope of those patents that are brought to its attention. OMG specifications are prospective and advisory only. Prospective users are responsible for protecting themselves against liability for infringement of patents.

GENERAL USE RESTRICTIONS

Any unauthorized use of this specification may violate copyright laws, trademark laws, and communications regulations and statutes. This document contains information which is protected by copyright. All Rights Reserved. No part of this work covered by copyright herein may be reproduced or used in any form or by any means--graphic, electronic, or mechanical, including photocopying, recording, taping, or information storage and retrieval systems-without permission of the copyright owner.

DISCLAIMER OF WARRANTY

WHILE THIS PUBLICATION IS BELIEVED TO BE ACCURATE, IT IS PROVIDED "AS IS" AND MAY CONTAIN ERRORS OR MISPRINTS. THE OBJECT MANAGEMENT GROUP AND THE COMPANIES LISTED ABOVE MAKE NO WARRANTY OF ANY KIND, EXPRESS OR IMPLIED, WITH REGARD TO THIS PUBLICATION, INCLUDING BUT NOT LIMITED TO ANY WARRANTY OF TITLE OR OWNERSHIP, IMPLIED WARRANTY OF MERCHANTABILITY OR WARRANTY OF FITNESS FOR A PARTICULAR PURPOSE OR USE. IN NO EVENT SHALL THE OBJECT MANAGEMENT GROUP OR ANY OF THE COMPANIES LISTED ABOVE BE LIABLE FOR ERRORS CONTAINED HEREIN OR FOR DIRECT, INDIRECT, INCIDENTAL, SPECIAL, CONSEQUENTIAL, RELIANCE OR COVER DAMAGES, INCLUDING LOSS OF PROFITS, REVENUE, DATA OR USE, INCURRED BY ANY USER OR ANY THIRD PARTY IN CONNECTION WITH THE FURNISHING, PERFORMANCE, OR USE OF THIS MATERIAL, EVEN IF ADVISED OF THE POSSIBILITY OF SUCH DAMAGES.

The entire risk as to the quality and performance of software developed using this specification is borne by you. This disclaimer of warranty constitutes an essential part of the license granted to you to use this specification.

RESTRICTED RIGHTS LEGEND

Use, duplication or disclosure by the U.S. Government is subject to the restrictions set forth in subparagraph (c) (1) (ii) of The Rights in Technical Data and Computer Software Clause at DFARS 252.227-7013 or in subparagraph (c)(1) and (2) of the Commercial Computer Software - Restricted Rights clauses at 48 C.F.R. 52.227-19 or as specified in 48 C.F.R. 227-7202-2 of the DoD F.A.R. Supplement and its successors, or as specified in 48 C.F.R. 12.212 of the Federal Acquisition Regulations and its successors, as applicable. The specification copyright owners are as indicated above and may be contacted through the Object Management Group, 109 Highland Avenue, Needham, MA 02494, U.S.A.

TRADEMARKS

CORBA®, CORBA logos®, FIBO®, Financial Industry Business Ontology®, FINANCIAL INSTRUMENT GLOBAL IDENTIFIER®, IIOP®, IMM®, Model Driven Architecture®, MDA®, Object Management Group®, OMG®, OMG Logo®, SoaML®, SOAML®, SysML®, UAF®, Unified Modeling Language®, UML®, UML Cube Logo®, VSIPL®, and XMI® are registered trademarks of the Object Management Group, Inc.

For a complete list of trademarks, see: http://www.omg.org/legal/tm_list.htm. All other products or company names mentioned are used for identification purposes only, and may be trademarks of their respective owners.

COMPLIANCE

The copyright holders listed above acknowledge that the Object Management Group (acting itself or through its designees) is and shall at all times be the sole entity that may authorize developers, suppliers and sellers of computer software to use certification marks, trademarks or other special designations to indicate compliance with these materials.

Software developed under the terms of this license may claim compliance or conformance with this specification if and only if the software compliance is of a nature fully matching the applicable compliance points as stated in the specification. Software developed only partially matching the applicable compliance points may claim only that the software was based on this specification, but may not claim compliance or conformance with this specification. In the event that testing suites are implemented or approved by Object Management Group, Inc., software developed using this specification may claim compliance or conformance with the specification only if the software satisfactorily completes the testing suites.

OMG's Issue Reporting Procedure

All OMG specifications are subject to continuous review and improvement. As part of this process we encourage readers to report any ambiguities, inconsistencies, or inaccuracies they may find by completing the Issue Reporting Form listed on the main web page https://www.omg.org, under Documents, Report a Bug/Issue (https://issues.omg.org/issues/create-new-issue).

Table of Contents

1 Sc	cope	1
1.1	Introduction	1
	Overview	
1.3	Metadata	2
2 C	onformance	3
3 Re	eferences	4
3.1	Normative References	4
3.2	Non-Normative References	5
4 Te	erms and Definitions	6
5 S _V	ymbols	7
•	Symbols	
	Abbreviations	
6 Ac	dditional Information	8
	Acknowledgments	
	Notation	
7 Ar	rchitecture	11
7.1	"About" the LCC Ontologies	11
7.2	Namespace Definitions	11
8 La	anguage Ontologies	13
8.1	Overview	13
8.2	Module: Languages	13
8.3	Ontology: Language Representation	13
8.4	Ontology: ISO 639-1 Language Codes	29
8.5	Ontology: ISO 639-2 Language Codes	29
9 Cd	ountry Ontologies	31
9.1	Overview	31
9.2	Module: Countries	31
9.3	Ontology: Country Representation	31
	Ontology: ISO 3166-1 Country Codes	
	Ontology: ISO 3166-2 Subdivision Codes	
9.6	Ontology: Standard Country or Area Codes for Statistical Use (M49)	43
Anne	ex A: Deliverables	45

Preface

OMG

Founded in 1989, the Object Management Group, Inc. (OMG) is an open membership, not-for-profit computer industry standards consortium that produces and maintains computer industry specifications for interoperable, portable, and reusable enterprise applications in distributed, heterogeneous environments. Membership includes Information Technology vendors, end users, government agencies, and academia.

OMG member companies write, adopt, and maintain its specifications following a mature, open process. OMG's specifications implement the Model Driven Architecture® (MDA®), maximizing ROI through a full-lifecycle approach to enterprise integration that covers multiple operating systems, programming languages, middleware and networking infrastructures, and software development environments. OMG's specifications include: UML® (Unified Modeling Language®); CORBA® (Common Object Request Broker Architecture); CWM™ (Common Warehouse Metamodel™); and industry-specific standards for dozens of vertical markets.

More information on the OMG is available at https://www.omg.org/.

OMG Specifications

As noted, OMG specifications address middleware, modeling and vertical domain frameworks. All OMG Specifications are available from the OMG website at:

https://www.omg.org/spec

All of OMG's formal specifications may be downloaded without charge from our website. (Products implementing OMG specifications are available from individual suppliers.) Copies of specifications, available in PostScript and PDF format, may be obtained from the Specifications Catalog cited above or by contacting the Object Management Group, Inc. at:

OMG Headquarters 109 Highland Avenue Needham, MA 02494 USA

Tel: +1-781-444-0404 Fax: +1-781-444-0320 Email: pubs@omg.org

Certain OMG specifications are also available as ISO standards. Please consult http://www.iso.org

Issues

The reader is encouraged to report any technical or editing issues/problems with this specification via the report form at:

https://issues.omg.org/issues/create-new-issue

1 Scope

1.1 Introduction

The Languages, Countries, and Codes (LCC) Specification provides metamodels, in the form of ontologies, and model files that consist of individuals defined by those metamodels, representing commonly used codes for the representation of languages and regions, including countries and their subdivisions. While most organizations recognize the ISO 639 standard as the primary source for definition of languages world-wide, and many organizations use the country codes contained in ISO 3166, most governments maintain their own extensions and modifications to the ISO 3166 codes for political and other purposes. Many also reference the United Nations Standard country or area codes for statistical use (M49) together with ISO 3166 as the basis for managing and interpreting regional statistical information. In response to this need and given that the ISO and U.N. codes have not been published by those organizations as RDF vocabularies to date, the OMG LCC standard is designed to fill the gap. It supports the ISO standard language and country codes, the UN M49 region codes, and enables development of other sets of codes using a standard vocabulary and ontology for languages, regions, and countries that users might require. These ontologies are essential for many government, commercial, and academic applications and ontology development activities, ranging from business vocabularies, taxonomies, and nomenclatures, to semantically rich applications, and at OMG, they are required to support the Financial Industry Business Ontology (FIBO) family of standards, among others.

1.2 Overview

Issue #: LCC11-10

The Languages, Countries and Codes (LCC) specification includes two modules:

- (1) Languages, which includes three ontologies:
 - Language Representation, which provides the concepts and relationships that correspond to all six parts of ISO 639 and are derived from ISO 639-4,
 - ISO 639-1 Language Codes, which covers the two character codes representing the 180+ languages that are most commonly used in terminology, lexicography, and linguistics, and
 - ISO 639-2, which provides the three character codes for all of the languages specified in ISO 639-1 as well as additional languages and language groups that are relatively commonly used.
- (2) Countries, which includes the following:
 - Country Representation, which provides the concepts and relationships defining geographic regions, geopolitical entities, countries, subdivisions, high-level relationships between them, and related coding systems,
 - couning systems.
 - ISO 3166-1 Country Codes, which covers the two and three character country codes representing the almost 250 countries, territories, and other entities that are recognized by the United Nations,

- ISO 3166-2 Subdivision Codes, including a small ontology representing high-level region types and individual ontologies for every country that has submitted region codes to the U.N., that provide composite (country + subdivision) codes and subdivision definitions for all of the entities covered by ISO 3166-1, and
- In addition to the ISO 3166 countries and regions, the higher level U.N. M49 statistical region codes are included to support multinational, regional requirements (e.g., continents and some subcontinental but multinational regions).

Coverage of the other parts of ISO 639, including ISO 639-3, which provides comprehensive coverage of every known individual language spoken around the world, including many historical and extinct languages, ISO 639-5, which includes language families and groups, and ISO 639-6, which addresses language variants, may be added as requirements for these codes arise.

Based on feedback from the user community, the ODM XMI and UML XMI representations cover the primary ontologies only, rather than the ontologies and all reference data files, such as individuals for country subdivisions, some of which are quite large and cumbersome to use in a UML modeling environment.

1.3 Metadata

Annotations on concepts, properties, and individuals in this specification follow the general policies recommended by the OMG Architecture Board, including the use of (1) the Dublin Core Metadata Terms [Dublin Core], (2) the Simple Knowledge Organization System (SKOS) [SKOS], and (3) the OMG's Specification Metadata [OMG AB Specification Metadata]. In general, every element in the ontologies must have a definition, and in many cases in the Language Representation and Country Representation ontologies, the source section of the relevant standard is referenced.

2 Conformance

Issue #: LCC11-1

The Languages, Countries, and Codes (LCC) specification provides a number of possible conformance points for implementers. These are as follows:

- (1) Specification-level conformance with the RDF/OWL ontologies, which means that the subject application formally imports all of the LCC ontologies (*i.e.*, through owl:imports statements in another ontology or via loading the full set of ontologies for reference in a knowledge base that supports RDF/OWL) with no resulting logical inconsistencies;
- (2) Ontology-level conformance which means that the subject application formally imports one or more of the LCC ontologies with no resulting logical inconsistencies;
- (3) Linked Data-level conformance which means that the subject application references, one or more of the LCC ontologies or individuals.

For any conformance point, any references to individuals must use, or provide a mapping to, the standard LCC URI, and any properties accessed or stored within the scope of LCC must use or provide a mapping to the standard LCC URI. Implementers may extend any of the LCC ontologies as necessary, to add language or country codes required between releases, or to add application-specific codes needed to address various requirements. Typically such extensions will entail ontology-level conformance. We encourage implementers to submit any requirements for extension to the relevant LCC task force, as appropriate.

Note that ontology-level conformance implies that there is a list of LCC ontologies that have been imported into the conforming application, tool, or ontology. Implementers are required to provide that list with their conformance statements, including the appropriate <code>owl:versionIRI</code> for each of the LCC ontologies they support.

3 References

3.1 Normative References

Note that for the ISO specifications listed herein, in cases where there are registration authorities (RA) for the codes, the latest version as of the <code>owl:versionIRI</code> in the ontology metadata has been used for development of this specification. The latest version published by the relevant RA is more recent than what has been published by ISO in all cases. The task force intends that subsequent revisions of this specification should be maintained in such a way as to be current with respect to the codes published by the appropriate RA to the degree possible.

Reference	Description
[Dublin Core]	DCMI Metadata Terms, Issued 2013-06-14 by the Dublin Core Metadata Initiative. Available at http://www.dublincore.org/documents/dcmi-terms/ .
[ISO 639-1]	ISO 639-1:2002
	Codes for the representation of names of languages – Part 1: Alpha-2 code
[ISO 639-2]	ISO 639-2:1998
	Codes for the representation of names of languages – Part 2: Alpha-3 code
[ISO 639-3]	ISO 639-3:2007
	Codes for the representation of names of languages – Part 3: Alpha-3 code for comprehensive coverage of languages
[ISO 639-4]	ISO 639-4:2010
	Codes for the representation of names of languages – Part 4: General principles of coding of the representation of names of languages and related entities, and application guidelines
[ISO 639-5]	ISO 639-5:2008
	Codes for the representation of names of languages – Part 5: Alpha-3 code for language families and groups
[ISO 639-6]	ISO 639-6:2009
	Codes for the representation of names of languages – Part 6: Alpha-4 code for comprehensive coverage of language variants
[ISO 704]	ISO 704:2000 Terminology Work – Principles and Methods
[ISO 1087]	ISO 1087-1:2000 Terminology – Vocabulary – Part 1: Theory and application
[ISO 3166-1]	ISO 3166-1:2013
	Codes for the representation of names of countries and their subdivisions – Part 1: Country codes
[ISO 3166-2]	ISO 3166-2:2013
	Codes for the representation of names of countries and their subdivisions – Part 2: Country subdivision code
[ISO 3166-3]	ISO 3166-3:2013
i .	I .

	Codes for the representation of names of countries and their subdivisions – Part 3: Code for formerly used names of countries	
[MOF Core]	Meta Object Facility (MOF TM) Core. Available at http://www.omg.org/spec/MOF/	
[MOF XMI]	MOF 2/XMI (XML Metadata Interchange) Mapping Specification. Available at http://www.omg.org/spec/XMI/	
[ODM]	Ontology Definition Metamodel (ODM. Available at http://www.omg.org/spec/ODM/	
[OMG AB Specification Metadata]	OMG Architecture Board recommendations for specification of ontology metadata, Available at http://www.omg.org/techprocess/ab/SpecificationMetadata.rdf	
[OWL 2]	OWL 2 Web Ontology Language Quick Reference Guide (Second Edition), W3C Recommendation 11 December 2012. Available at http://www.w3.org/TR/2012/REC-owl2-quick-reference-20121211/ .	
[RDF Concepts]	RDF 1.1 Concepts and Abstract Syntax. Richard Cyganiak, David Wood and Markus Lanthaler, Editors. W3C Recommendation, 25 February 2014. Available at http://www.w3.org/TR/rdf11-concepts/	
[RDF Schema]	RDF Schema 1.1. Dan Brickley and R.V. Guha, Editors. W3C Recommendation, 25 February 2014. Available at http://www.w3.org/TR/rdf-schema/.	
[SKOS]	SKOS Simple Knowledge Organization System Reference, W3C Recommendation 18 August 2009. Available at http://www.w3.org/TR/2009/REC-skos-reference-20090818/ .	
[UML2]	Unified Modeling Language™ (UML®). Available at http://www.omg.org/spec/UML/	
[Unicode]	The Unicode Standard, Version 3, The Unicode Consortium, Addison-Wesley, 2000. ISBN 0-201-61633-5, as updated from time to time by the publication of new versions. (See http://www.unicode.org/unicode/standard/versions/ for the latest version and additional information on versions of the standard and of the Unicode Character Database).	
[UTF-8]	RFC 3629: UTF-8, a transformation format of ISO 10646. F. Yergeau. IETF, November 2003, http://www.ietf.org/rfc/rfc3629.txt	
[W3C Datatypes in RDF and OWL]	XML Schema Datatypes in RDF and OWL, W3C Working Group Note 14 March 2006, Available at http://www.w3.org/TR/2006/NOTE-swbp-xsch-datatypes-20060314/ .	
[XML Schema Datatypes]	[ML Schema Datatypes] XML Schema Part 2: Datatypes. W3C Recommendation 28 October 2004. Available at http://www.w3.org/TR/xmlschema-2/ .	

3.2 Non-Normative References

The following informative documents are referenced in this specification:

Reference	Description
[BCP 47]	BCP 47, Tags for Identifying Languages, see http://tools.ietf.org/html/bcp47
[DL Handbook]	THE DESCRIPTION LOGIC HANDBOOK: Theory, implementation, and

applications. Baader, McGuinness, Nardi, and Patel-Schneider, editors. Cambridge University Press, Cambridge, United Kingdom, 2003.

4 Terms and Definitions

For the purposes of this specification, the following terms and definitions apply. See sections 8 and 9 in this specification for more detailed definitions of several of the terms listed below.

Term	Definition	
country	a geopolitical entity representing a country or dependent territory	
country subdivision	a geopolitical entity, typically a division of a country, dependency, or other area of special geopolitical interest related to a country or other geopolitical entity	
geographic region identifier	a string of letters assigned to a country or other geopolitical region for the purpose of uniquely representing it	
language	a systematic use of sounds, characters, symbols or signs to communicate meaning	
language identifier	a string of characters that uniquely identifies a linguistic entity	
ontology	An ontology specifies a rich description of the Terminology, concepts, nomenclature	
	 Relationships among and between concepts and individuals Sentences distinguishing concepts, refining definitions and relationships (constraints, restrictions, regular expressions) relevant to a particular domain or area of interest¹. 	

¹ Kendall, Elisa and McGuinness, Deborah: "Ontology 101: An Introduction to Knowledge Representation & Ontology Development", Tutorial given at Smart Data 2015, August 18th, 2015, San Jose, CA.

5 Symbols

5.1 Symbols

There are no symbols introduced by this specification.

5.2 Abbreviations

The following abbreviations are used throughout this specification:

IRI – Internationalized (Uniform) Resource Identifier

LCC - Languages, Countries and Codes

OWL – Web Ontology Language

ODM – Ontology Definition Metamodel

RDF – Resource Definition Framework

UML – Unified Modeling Language

URI – Uniform Resource Identifier

URL – Uniform Resource Locator

XMI - XML Metadata Interchange

XML – eXtensible Markup Language

6 Additional Information

6.1 Acknowledgments

The following organization submitted this specification:

- Adaptive, Inc.
- Thematix Partners LLC
- Unisys

The following companies and organizations are strong supporters of this specification:

- agnos.ai UK Ltd.
- EDM Council

6.2 Notation

The diagrams included herein are ODM-compliant UML diagrams, in other words, they conform to the UML Profiles for RDF and OWL specified in the OMG's Ontology Definition Metamodel [ODM] Specification. This includes the set of UML stereotypes and graphical notation used in the diagrams provided.

The color scheme employed in these diagrams includes:

- Basic OWL Classes: white for classes defined within the current (local) ontology, amber for classes defined within an imported (referenced) ontology
- OWL Restriction Classes and other Class Expressions (unions, intersection, complements): green
- OWL Object Properties: blue
- OWL Data Properties: dark gray
- OWL Datatypes: pink
- OWL Individuals: light gray

These colors are provided for clarification purposes only, and are non-normative.

Within the context of this, a module is a group of ontologies, organized as a subdomain with respect to the LCC namespace and as a folder from a file management perspective. Several ontologies are contained in each of the two modules in this specification, which include Languages and Countries. For each module there is an "about" file, which provides metadata about the module, specified herein in tabular form. Each of the primary ontologies in a given module is defined as an ODM-compliant UML model as well as in OWL (aside from the "about" file, which is expressed in RDF/XML-serialized OWL and Turtle-serialized OWL only). The normative ontologies, and the language and country individuals are expressed in ODM XMI (i.e., XMI that conforms to the ODM metamodels for RDF and OWL), ODM UML XMI (i.e., that conforms to the UML Profiles for RDF and OWL in the ODM specification), and in RDF/XML-serialized and Turtle-serialized OWL 2.

The notation used to represent description logic expressions (i.e., the expressions in the Parent columns in class tables containing ontology details) is consistent with the notation defined in the Description Logic Handbook [DL Handbook].

Some of the basics are described in Table 6.1, below. Note that this is not intended to be comprehensive, but includes the primary patterns that are used in the LCC specification, for property restrictions in particular.

Table 6.1: Description Logic Expressions Notation

Construct	Description	Notation
Boolean Connectives and Enumeration		
intersection	The intersection of two classes consists of exactly those individuals which are instances of both classes.	$C \cap D$
union	The union of two classes contains every individual which is contained in at least one of these classes.	$C \cup D$
enumeration	An enumeration defines a class by enumerating all its instances.	oneOf $(i_1, i_2, i_3, \dots i_n)$
Property Restrictions		
universal quantification	Universal quantification is used to specify a class of individuals for which all related individuals must be instances of a given class (i.e., allValuesFrom in OWL).	∀R.C, where R is the relation (property) and C is the class that constrains all values for related individuals
existential quantification	Existential quantification is used to specify a class as the set of all individuals that are connected via a particular property to at least one individual which is an instance of a certain class (i.e., someValuesFrom in OWL).	∃R.C, where R is the relation (property) and C is the class that constrains some values of related individuals
individual value	Individual value restrictions are used to specify classes of individuals that are related to one particular individual (i.e., hasValue in OWL).	$\forall R.I$, where R is the relation (property) and I is the individual
exact cardinality	Cardinality (number) restrictions specify classes by restricting the cardinality on the sets of fillers for roles	= n R (for unqualified restrictions)
	(relationships, or properties in OWL). Exact cardinality restrictions restrict the cardinality of possible fillers to exactly the number specified.	= n R.C (for qualified restrictions, i.e., including onClass or on DataRange)
maximum cardinality	Maximum cardinality restrictions restrict the cardinality of possible fillers to at most the number specified (inclusive).	
		\leq n R.C (for qualified restrictions)
minimum cardinality	Minimum cardinality restrictions restrict the cardinality of possible fillers to at least the number specified (inclusive).	
		\geq n R.C (for qualified restrictions)
Class Axioms		
equivalent classes	Two classes are considered equivalent if they contain exactly the same individuals.	≡ C
disjoint classes	Disjointness means that membership in one class specifically excludes membership in another.	¬ C

Within the tabular representation for restrictions in the tables included herein, the identifiers for the restrictions shown in the diagrams are included parenthetically following the logic expressions. These are not part of the logic, but are included for comparison purposes.

Additionally, some restrictions are nested, whereby the content of an embedded (nested) restriction is also included parenthetically. In these cases, all of the identifiers will be included, also parenthetically, following the complete specification of the complex restriction. Note too that in the case of complex restrictions, where there are nested elements in parentheses, the "dot notation" used as a separator between a property and the role filler is replaced with the embedded parenthetical filler definition. A "role" from a description logic perspective is essentially a property in OWL, and the role "filler" is the class or individual that provides the value for that role in a given axiom (i.e., in a restriction or other logic expression).

The majority of the property restrictions specified in LCC are defined as necessary conditions for class membership, rather than sufficient conditions. As a result, the tables assume that necessary conditions are the default and only in cases where a restriction imposes sufficient conditions will that be stated.

7 Architecture

7.1 "About" the LCC Ontologies

Issue #: LCC11-19

The "about" files for LCC provide content describing the specification and each of the modules, complementing the content in this specification and in some cases duplicating it in the form of RDF/OWL metadata. These files are designed to (1) describe the machine-readable content of the specification for people who download that content directly and import it into tools that can interpret and display those files, (2) for potential use in tagging the specification document on the OMG site, and (3) to provide high-level ontologies including AboutLCC-1.24.rdf and AboutLCC-1.24-Regions.rdf that import all of the constituent ontologies for ease of use (similar to "make files" for software).

Issue #: LCC11-26

About LCC-1.+2 imports all the normative ontologies excluding those for the Regions (of which there are over 200). About LCC-1.+2-Regions imports this file and also all the Region files, so can be used by itself.

Additionally, there are version-independent metadata ontologies that provide the complete structure as a hierarchical set of Modules (as defined in [OMG AB Specification Metadata]), with the Dublin Core hasPart property used to represent the top-down hierarchy. These metadata ontologies are:

- AboutLCC
- Languages/AboutLanguages
- Countries/AboutCountries
- Countries/Regions/AboutRegions

7.2 Namespace Definitions

The namespaces and prefixes corresponding to external elements required for use in LCC are provided. Table 7.1 lists the prefixes and namespaces on which LCC depends that are external to LCC. Table 7.2 provides the namespace declarations required for use of LCC itself. The prefixes provided in Tables 7.1 and 7.2 are normative, and their use is required in any conformant extension.

Table 7.1: Prefix and Namespaces for referenced/external vocabularies

Namespace Prefix	Namespace
rdf	http://www.w3.org/1999/02/22-rdf-syntax-ns#
rdfs	http://www.w3.org/2000/01/rdf-schema#
owl	http://www.w3.org/2002/07/owl#

xsd	http://www.w3.org/2001/XMLSchema#
dct	http://purl.org/dc/terms/
skos	http://www.w3.org/2004/02/skos/core#
sm	http://www.omg.org/techprocess/ab/SpecificationMetadata/

The namespace approach taken for LCC is based on OMG guidelines and is constructed as follows:

Issue #: LCC11-11

- A standard prefix https://www.omg.org/spec/
- The abbreviation for the specification: in this case LCC
- The ontology name (including the module)

Note that the URI/IRI strategy for the ontologies in LCC takes a "slash" rather than "hash" approach, in order to accommodate server-side applications. Namespace prefixes are constructed as follows with the components separated by "-":

- The specification abbreviation: lcc
- An abbreviation for the ontology name

The namespaces and prefixes corresponding for the Languages, Countries, and Codes ontologies are summarized in Table 7.2. These are given by module, and within a module in alphabetical order, rather than with any intent to show imports relationships. The table includes the namespace definitions for the "about" files that are part of the machine-readable deliverables for the specification, but that are not required for imports closure. Note that these are not versioned, although version IRIs are included in every OWL ontology and are documented in the metadata for each of them.

Issue #: LCC11-19, LCC11-11, LCC11-3

Table 7.2: Prefix and Namespaces for Languages, Countries, and Codes (LCC)

Namespace Prefix	Namespace
lcc-spc	https://www.omg.org/spec/LCC/AboutLCC/
lcc-spc-1.1	https://www.omg.org/spec/LCC/1.1/AboutLCC-1.1/
lcc-spc-1.1-reg	https://www.omg.org/spec/LCC/1.1/AboutLCC-1.1-Regions/
lcc-lng	https://www.omg.org/spec/LCC/Languages/AboutLanguages/
lcc-lr	https://www.omg.org/spec/LCC/Languages/LanguageRepresentation/
lcc-639-1	https://www.omg.org/spec/LCC/Languages/ISO639-1-LanguageCodes/
1cc-639-2	https://www.omg.org/spec/LCC/Languages/ISO639-2-LanguageCodes/
lcc-cty	https://www.omg.org/spec/LCC/Countries/AboutCountries/

lcc-cr	https://www.omg.org/spec/LCC/Countries/CountryRepresentation/
lcc-3166-1	https://www.omg.org/spec/LCC/Countries/ISO3166-1-CountryCodes/
lcc-3166-2	https://www.omg.org/spec/LCC/Countries/ISO3166-2-SubdivisionCodes/
lcc-m49	https://www.omg.org/spec/LCC/Countries/UN-M49-RegionCodes/

Issue #: LCC11-11

Individual namespace prefixes for the ISO 3166-2 region codes are formulated as "lcc-3166-2-<xx>", where <xx> is a two-character, lower case code corresponding to the ISO 3166-1 alpha 2 code for the country whose regions are represented therein. Individual namespaces for the ISO 3166-2 region codes are formulated as <a href="https://www.omg.org/spec/LCC/Countries/Regions/ISO3166-2-SubdivisionCodes-<XX>">https://www.omg.org/spec/LCC/Countries/Regions/ISO3166-2-SubdivisionCodes-<XX>, where <XX> is a two-character, upper case code corresponding to the ISO 3166-1 alpha 2 code for the country whose regions are represented therein. See Annex B for a complete list of the namespaces and corresponding countries for which region codes are available.

8 Language Ontologies

8.1 Overview

This section defines the terms, definitions, relationships, and additional logic specified in the ontologies that make up the Languages Module.

8.2 Module: Languages

Issue #: LCC11-3, LCC11-10

The Languages module includes three primary ontologies, as well as an "about" file, namely:

- Language Representation, which provides the concepts and relationships that correspond to all six parts of ISO 639 and are derived primarily from ISO 639-4;
- ISO 639-1 Language Codes, which covers the two character codes representing the 180+ languages that are most commonly used in terminology, lexicography, and linguistics; and
- ISO 639-2, which provides the three character codes for all of the languages specified in ISO 639-1 as well as additional languages and language groups that are relatively commonly used.

Metadata contained in the "about" file that describes the module is given in Table 8.1.

Issue #: LCC1<u>2</u>1-<u>21</u>11

Table 8.1: Languages Module Metadata

Metadata Term	Value
sm:filename	AboutLanguages.rdf
sm:fileAbbreviation	lcc-lng
OntologyIRI	https://www.omg.org/spec/LCC/Languages/AboutLanguages/
owl:versionIRI	https://www.omg.org/spec/LCC/2019020120211101/Languages/ AboutLanguages/
sm:moduleName	Languages
sm:moduleAbbreviation	LCC-LNG
sm:moduleVersion	1. <u>2</u> 9
sm:moduleAbstract	This module contains ontologies representing languages commonly used in business, including human and machine-interpretable languages. The main body of the module is based on ISO 639 as well as the language element of the Language Tag specified in BCP 47 (RFC 4646, RFC 4647), to provide a systematic

8.3 Ontology: Language Representation

This ontology, based on ISO 639 as well as the language element of the Language Tag specified in BCP 47 ([BCP 47], RFC 4646, RFC 4647), provides a systemic description of the vocabulary used for language representation, including natural and artificial languages.

ISO 639 provides two language codes, one as a two-letter code (ISO 639-1) and another as a three-letter code (ISO 639-2, ISO 639-3, ISO 639-5) for the representation of names of languages. ISO 639-1 was devised primarily for use in terminology, lexicography, and linguistics. ISO 639-2 represents all of the languages contained in ISO 639-1, additional languages and language groups, as they may be coded for special purposes when more specificity in coding is needed. The languages listed in ISO 639-1 are a subset of the languages listed in ISO 639-2; every language code element in the two-letter code has a corresponding language code element in the three-letter code, but not necessarily vice versa. ISO 639-4 provides the basis for describing languages, as defined in this ontology, and additional codes are provided in 639-5 and other parts of the standard, again with more details about macrolanguages, other lesser known independent languages, and special language groups.

ISO 639-3 extends the set of three-letter codes provided in 639-2 to cover all of the natural, human languages in use today, along with many well-known ancient, extinct, and historical languages, including written and signed languages. It also identifies the codes found in 639-2 that represent families or groups of languages rather than a single human language, depending on the perspective of the consumer.

The Registration Authority for ISO 639-1 is the International Information Centre for Terminology, ISO 639-1/RA. This organization is responsible for maintenance of Part-1, and more information can be found at http://www.infoterm.info/standardization/iso_639_1_2002.php, although the actual code set is maintained by the US Library of Congress, together with the code set for ISO 639-2.

The Registration Authority for ISO 639-2 is the Library of Congress, ISO 639-2/RA. The Library of Congress is responsible for maintenance of Part-2, at http://www.loc.gov/standards/iso639-2/iso639-2ra.html. Current code sets for ISO 639-1 and ISO 639-2 are available from this site, as mentioned above. In addition to the material covered in the basic standard, the Library of Congress also publishes the German names for all languages, which is reflected in the properties given below. See http://loc.gov/standards/iso639-2/php/code_list.php for the latest release.

The Registration Authority for ISO 639-3 is SIL International, ISO 639-3/RA. SIL International is responsible for maintenance of Part-3, and more information can be found at http://www.sil.org/iso639-3/default.asp.

The codes included herein also correspond to the language element of the Language Tag specified in BCP 47 (RFC 4646, RFC 4647), and can be used for matching or other application development purposes (e.g., use of language identifier literals in applications that build up the RFC 4646 based tags).

This ontology (Language Representation) defines the model for the standard, based in part on ISO 639-4, with individual codes for the other parts of the standard represented in dependent models.

Issue #: LCC11-11, LCC11-24
Issue #: LCC12-9

Table 8.2: Language Representation Ontology Metadata

Metadata Term	Value
sm:filename	LanguageRepresentation.rdf
sm:fileAbbreviation	lcc-lr
OntologyIRI	https://www.omq.org/spec/LCC/Languages/LanguageRepresentation/
owl:versionIRI	https://www.omg.org/spec/LCC/ 201 9020120211101/Languages/ LanguageRepresentation/
sm:directSource	ISO 639-1 Codes for the representation of names of languages - Part 1: Alpha-2 code, First edition, 2002-07-15
	ISO 639-2 Codes for the representation of names of languages - Part 2: Alpha-3 code, First edition, 1998-11-01
	ISO 639-3 Codes for the representation of names of languages - Part 3: Alpha-3 code for comprehensive coverage of languages, First edition, 2007-02-01
	ISO 639-4 Codes for the representation of names of languages - Part 4: General principles of coding of the representation of names of languages and related entities, and application guidelines, First edition, 2010-07-15
	ISO 639-5 Codes for the representation of names of languages - Part 5: Alpha-3 code for language families and groups, First edition, 2008-05-15
	ISO 639-6 Codes for the representation of names of languages - Part 6: Alpha-4 code for comprehensive coverage of language variants, First edition, 2009-12-01
sm:relatedSpecification	BCP 47, Tags for Identifying Languages, see http://tools.ietf.org/html/bcp47
sm:historyNote	This ontology is ultimately intended to represent all of ISO 639 for reference purposes, and to be sufficiently extensible to accommodate new sections or modifications as they are published. The current version of the ontology (including subordinate modules containing the language names and codes) provides a unique English name (i.e., the reference name from 639-3) for each language, with UTF-8 encoded literals specifying alternates in English, French, and Indigenous languages where present in the standard, and in German corresponding to the names on the LoC web site.
	1. Where multiple English names occur in 639-1 and 639-2, we have used the primary name specified in 639-2:1998 superseded by the latest revision posted by the registration authority, or, where multiples are specified by the registration authority, the reference name from ISO 639-3 as the 'named individual name' for a given language. For languages specified in ISO 639-1, there is at least one English name and at least one French name for every language, corresponding to exactly one alpha-2 code. Most languages from ISO 639-1 have at least one indigenous name. Most languages with codes available from the Library of Congress also have at least one German name. The correspondence between the alpha-2 codes and languages are made explicit in the individuals representing the codes

themselves, and can be inferred for the languages using an ${\tt OWL\ DL\ reasoner.}$

- 2. This release of the ontology covers all languages specified in parts 1 and 2 of the standard, and categorizes the alpha-3 codes from part 2 according to the categorization scheme provided in parts 3 and 4. Subsequent releases of the ontology will address additional languages covered in part 3, as well as additional components of the standard, such as equivalence to standards representing relevant scripts, as they become available, and the language groups covered by ISO 639-5.
- 3. We have used individuals to represent all alpha-2 and alpha-3 codes, which, in turn, have matching strings (tags) associated with them for use in a variety of applications to facilitate reasoning and mapping. The strings are provided as datatype properties of the individuals to support applications that may require them for RFC 4646-style tagging.
- 4. Note that some tools, including certain UML tools, are case insensitive. Thus, in cases where a language name collides with an alpha-2 or alpha-3 code, (i.e., Ga, Ewe, Fon, Ido, Lao, Tiv, Twi, Vai, and Yao), the names for the individual codes have been extended with '_' (e.g., 'ewe 1').
- 5. We found a few anomalies in the standards while developing this ontology. These include:
- (1) Bihari is included in the 2002 version of 639-1, in the 1998 version of 639-2, and in the online codes posted by the Library of Congress in 2007 for parts 1 and 2, with part 1 code of 'bh' and part 2 bibliographic and terminology codes of 'bih'. At that time, there was no discussion stating that Bihari is a collective language, although it was omitted from the downloadable data for 639-3. Since then, the language element has been renamed 'Bihari languages', in both English and French, without change to the corresponding language codes. The latest version of the code sets reflect this modification. Our assumption is that the trigraph for Bihari is a collective language code, which is supported by online research in Eastern Indic languages.
- (2) Serbo-Croatian was included in the 2002 version of 639-1, with part 1 code 'sh'. It was not mentioned in the 1998 version of 693-2, but appears in 639-3 with a language identifier of 'hbs', without codes for 639-2. As of 2010, Serbo-Croation has been eliminated from ISO 639-1 and 639-2 codes altogether, and the ontology reflects this.
- (3) Other changes in the latest version of the ontology include elimination of the 639-1 code for Moldavian, merging the language with Romanian, and additional English and French names for some languages, such as Dutch (to include Flemish, flamais), among others.
- (4) German names for languages in ISO 639-2 were added to the Library of Congress in 2014, and are supported in this version of the ontology.
- 6. The LCC 1.0 version of this ontology, published in advance of the 2017 New Orleans OMG Technical Meeting, was current as of 31 July 2017 with respect to the ISO 639-1

	and 639-2 codes included herein.
<u>s</u> &kos:changeNote	The http://www.omg.org/spec/LCC/20171801/Languages/LanguageRep resentation.rdf version of this ontology was revised to loosen the range constraints on the hasName properties to enable use of language tags, as stated in the LCC 1.1 RTF report.
skos:changeNote	The http://www.omg.org/spec/LCC/20190201/Languages/LanguageRep resentation.rdf version of this ontology was revised to loosen the domain constraint on the hasTag property to make it more broadly usable, and loosened the constraint that an Identifier identifies exactly 1 thing to at least 1 thing to address cases where identifiers are reused, as stated in the LCC 1.2 RTF report.

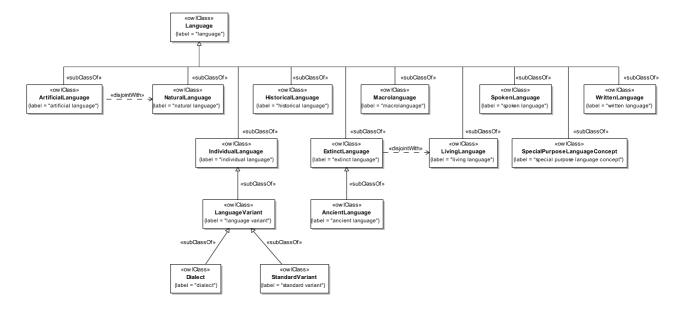


Figure 8.1 - Language Class Hierarchy

Figure 8.1 provides the primary inheritance hierarchy for languages, including the disjoint relationship between extinct and living languages.

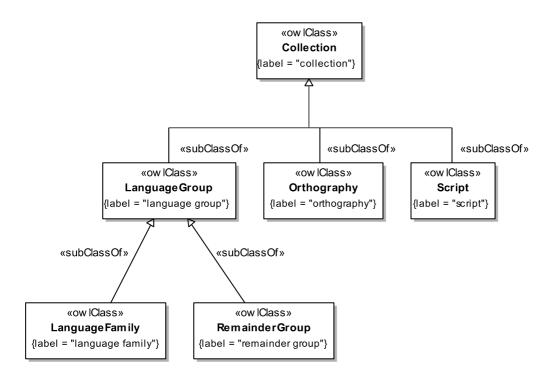


Figure 8.2 - Collection Class Hierarchy

The primary collection concepts are shown in Figure 8.2. These include not only language groups of various sorts but the concept of an orthography for a language and one or more scripts for a language, which are collections of rules and symbols.

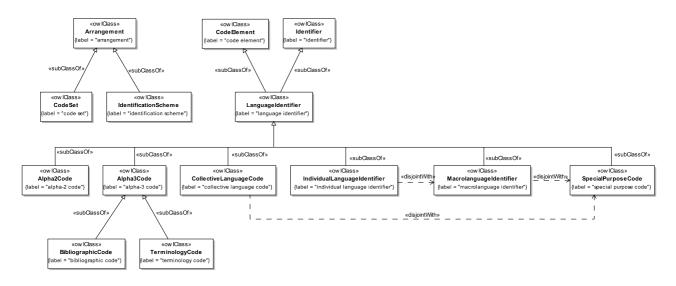


Figure 8.3 - Identifier and Code Class Hierarchy

Figure 8.3 provides a view of the identifier and code concepts in the ontology, including disjoint relationships among the three-character language codes.

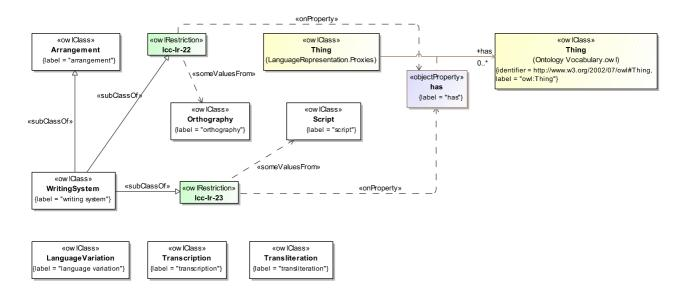


Figure 8.4 - Systems and Processes in Language Analysis

The remaining concepts defined in ISO 639, for several processes and systems related to language, are given in Figure 8.4.

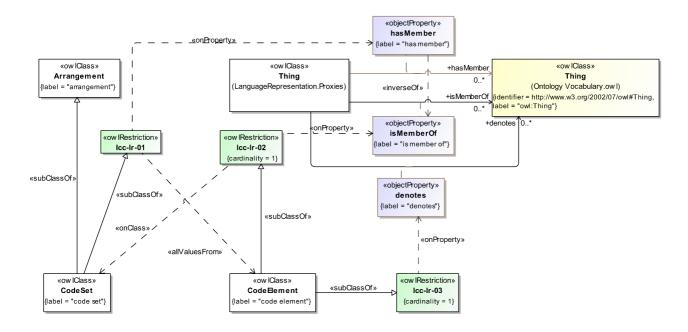
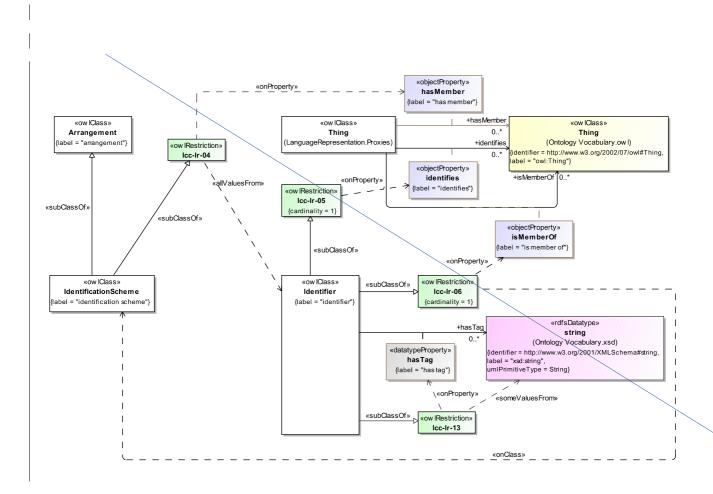


Figure 8.5 - Definition of Code Set and Code Element

Figure 8.5 elaborates the definitions for code sets and code elements, which are fundamental to both ISO 639 and ISO 3166.

Issue #: LCC12-9



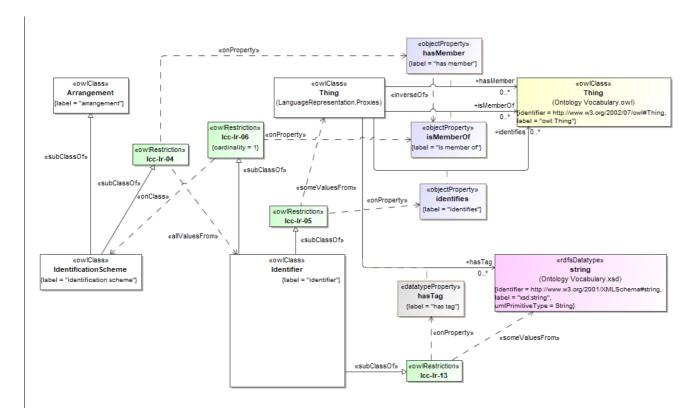


Figure 8.6 - Definition of Identification Schemes and Identifiers

Figure 8.6 defines identification schemes and identifiers, which are also fundamental to both ISO 639 and ISO 3166.

Issue #: LCC11-24

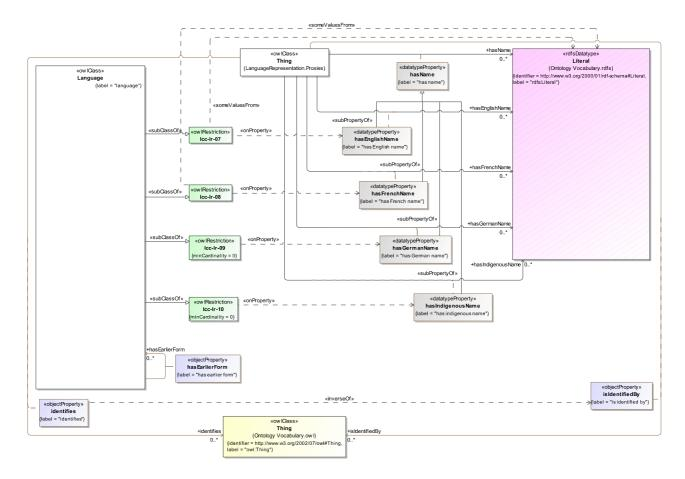


Figure 8.7 - Definition of Language

As shown in Figure 8.7, there are a number of potential names associated with a given language as specified in the ISO 639 standard. German names have been added to the standard on the registration authority web sites.

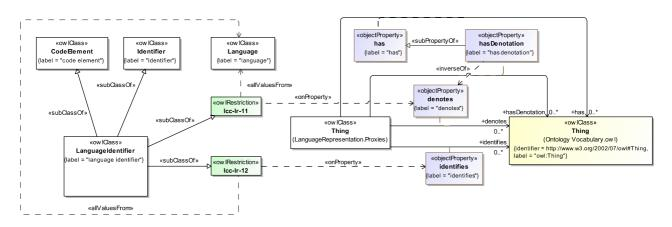


Figure 8.8 - Definition of Language Identifier

Figure 8.8 provides the full definition of a language identifier, which the various kinds of ISO 639 language codes inherit.

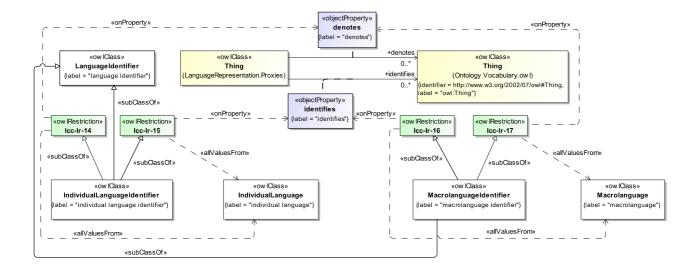


Figure 8.9 - Definition of Individual and Macrolanguage Identifiers

ISO 639 differentiates between individual language and macrolanguages, including between the respective identifiers, where a macrolanguage represents multiple individual languages in some contexts, but is treated as a single language in ISO 639-2, as shown in Figure 8.9.

Finally, Figure 8.10 provides the definitions for the identifiers specific to language groups and special purpose concepts, as used in ISO 639.

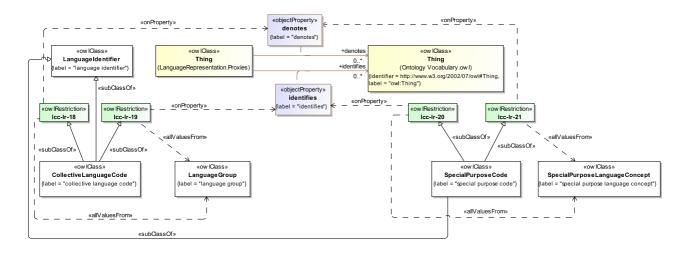


Figure 8.10 - Definitions of Identifiers for Language Groups and Special Purpose Concepts

The detailed annotations and axioms that comprise the ontology are provided in Table 8.3, below.

Table 8.3: Language Representation Ontology Details

Classes

Name	Annotations	Class Expressions
Alpha2Code (alpha-2 code)	<u>Definition</u> : a language identifier for a human language as defined by ISO 639-1, that is, a two-letter combination of characters used to represent a language or languages	Parent Class: LanguageIdentifier a
	Note: In the ISO 639-1 language code, each language identifier is composed of two letters (lower case letters from the Latin alphabet, corresponding to characters 97 through 122 of the UTF-8 encoding), without diacritical marks or other encodings of any kind.	
	Scope note: The identifiers are not abbreviations for the languages they identify. They are derived in some way from the indigenous language name or from preferences of the relevant speech community.	
	Source: Section 4.1, ISO 639-1	
	See also: https://en.wikipedia.org/wiki/UTF-8	
Alpha3Code (alpha-3 code)	<u>Definition</u> : a language identifier for a human language as defined by ISO 639, that is, a three-letter combination of characters used to represent a language or languages	Parent Class: LanguageIdentifier_
	Note: In the ISO 639-2 language code, each language identifier is composed of three letters (lower case letters from the Latin alphabet, corresponding to characters 97 through 122 of the UTF-8 encoding), without diacritical marks or other encodings of any kind.	
	Note: Two code sets are provided in ISO 639-2, one for bibliographic applications and one for terminology applications. Some of these are considered collective language codes, referring to a family of languages, and there are a few special purpose codes for use in various applications. ISO 639-3 provides a single, three character code for each individual language or macrolanguage. Additional codes for language families and groups are specified in other parts of the standard.	
	Source: Section 3.2, ISO 639-2	
	See also: https://en.wikipedia.org/wiki/UTF-8	
AncientLanguage (ancient language)	<u>Definition</u> : an extinct language that has an attested literature and is recognized as having special status in the academic community	1 Parent Class: ExtinctLanguage
	Note: Ancient languages may have either individual or collective language codes. See section 4.1.5, ISO 639-2, for an explanation of the	,

	latter case.	
	<u>Source</u> : Section 3.25 and 4.7, ISO 639-4	
Arrangement (arrangement)	<u>Definition</u> : a structure or means of organizing information such as a schema, numbering system, organization scheme, measurement system, taxonomy, or language for organizing information	
ArtificialLanguage (artificial language)	Definition: a language for human communication that has been artificially devised Note: Artificial languages do not include reconstructed languages or computer programming languages. Source: Section 3.28 and 4.8, ISO 639-4	Class Axiom: ¬ NaturalLanguage
BibliographicCode (bibliographic code)	<u>Definition</u> : an alpha-3 code that is a member of the set of bibliographic codes in ISO 639-2	eParent Class: Alpha3Code
CodeElement (code element)	Definition: a sequence of characters denoting something that it is associated with for some purpose, within a specified context, according to some rule set Source: ISO/IEC 11179-3 Information technology - Metadata registries (MDR) - Part 3: Registry metamodel and basic attributes, Third edition, 2013-02-15	Property Restriction: = 1 isMemberOf.CodeSet (lcc-lr-02) Property Restriction: = 1 denotes (lcc-lr-03)
CodeSet (code set, coding scheme)	Definition: a system of alpha-numeric symbols, or combinations of symbols, that stand for specified values in some context Source: ISO/IEC 11179-3 Information technology - Metadata registries (MDR) - Part 3: Registry metamodel and basic attributes, Third edition, 2013-02-15	Parent Class: Arrangement Property Restriction: ∀ hasMember.CodeElement (lcc-lr-01)
Collection (collection)	<u>Definition</u> : a grouping of some variable number of things (may be zero) that have some shared significance	
CollectiveLanguageCode (collective language code)	Definition: a language identifier or code used to represent a group of languages Note: See section 4.1.1, ISO 639-2, for an explanation of the usage of such codes, and section 4.1.3 to gain understanding of the distinction between collective language and macrolanguage codes. Source: Sections 3.3 and 4.1.1, and 4.1.3, ISO 639-2; Section 4.6, ISO 639-4	Parent Class: LanguageIdentifier Class Axiom: ¬ SpecialPurposeCode Property Restriction: ∀ denotes.LanguageGroup (lcc-lr-18) Property Restriction: ∀ identifies.LanguageGroup (lcc-lr-19)
Dialect (dialect)	Definition: a language variant that is specific to a geographical region or speech community Note: Dialects are typically represented via the same language code as the code for the primary language, with a few exceptions for well-known dialects. See sections 4.1.3 and 4.1.4, ISO 639-2 for additional details on the treatment of dialects in the standard. Source: Sections 3.8, 4.2, and 4.5, ISO 639-4; Sections 4.1.3 and 4.1.4, ISO 639-2	Parent Class: Language Variant

language)	<u>Definition</u> : an individual language or variant that is no longer in use and has no current descendant	
	Source: Section 3.24 and 4.7, ISO 639-4	Class Axiom: ¬ LivingLanguage
HistoricalLanguage (historicallanguage)	<u>Definition</u> : a well-known prior version of a living or extinct language	Parent Class: Language
	Source: Section 3.26 and 4.7, ISO 639-4	
IdentificationScheme (identification scheme)	<u>Definition</u> : a system for allocating identifiers to objects	Parent Class: Arrangement Property Restriction: ∀
	<u>Source</u> : ISO/IEC 11179-3 Information technology - Metadata registries (MDR) - Part 3: Registry metamodel and basic attributes, Third edition, 2013-02-15	hasMember.Identifier (lcc-lr-04)
Identifier (identifier)	<u>Definition</u> : a sequence of characters uniquely identifying something that it is associated with for some purpose and within a specified context	Property Restriction: = 1 isMemberOf.IdentificationScheme (lcc-lr- 06)
	Note: Text-valued tags are included here as they may be useful for automated transformation or encoding systems, such as those used to produce IETF compliant language tags in XML.	<u>Property Restriction</u> : — [1] identifies (lcc-lr-05)
		<u>Property Restriction</u> : ∃ hasTag.string (lcc-lr-13)
	Source: ISO/IEC 11179-3 Information technology - Metadata registries (MDR) - Part 3: Registry metamodel and basic attributes, Third edition, 2013-02-15	
	<u>Definition</u> : a language that can be distinguished from another language by some set of rules	Parent Class: Language
	Note: Identifiers in Parts 1, 2, and 3 of ISO 639 are assumed to denote distinct individual languages, unless the language name explicitly refers to a language group. See section 4.2 in ISO 639-4 for a detailed explanation of the definition of individual language in the context of the ISO 639 standard.	
	Source: Section 3.7, ISO 639-4	
	<u>Definition</u> : a language identifier whose scope is that of an individual (distinct) language <u>Source</u> : Section 3.7, ISO 639-3	Parent Class: LanguageIdentifier
(individual language identifier)		$\underline{Class\ Axiom} \colon \neg\ Macrolanguage Identifier$
		<u>Property Restriction</u> : ∀ denotes.IndividualLanguage (lcc-lr-14)
		$\frac{Property\ Restriction}{identifies.IndividualLanguage\ (lcc-lr-15)}$
Language (language)	<u>Definition</u> : a systematic use of sounds, characters, symbols or signs to communicate meaning	<u>Property Restriction</u> : ≥ 1 hasEnglishName (lcc-lr-07)
	Source: Section 3.6, ISO 639-4	$\frac{Property\ Restriction}{(loc-lr-08)} \ge 1\ hasFrenchName$
		<u>Property Restriction</u> : ≥ 0 hasGermanNam (lcc-lr-9)
		$\frac{\text{Property Restriction:}}{\text{hasIndigenousName}} \geq 0$
LanguageFamily (language family)	<u>Definition</u> : a group of individual languages related	l Parent Class: LanguageGroup

	to each other through common ancestry	
	Source: Section 3.11, ISO 639-4	
LanguageGroup (language group)	<u>Definition</u> : a collection of two or more individual languages, treated as a group for some purpose	Parent Class: Collection
	Note: See section 4.6 in ISO 639-4 for additional explanatory material for language groups.	
	<u>Direct source</u> : Section 3.10, ISO 639-4	
LanguageIdentifier (language identifier, language symbol)	<u>Definition</u> : a string of characters that uniquely identifies a linguistic entity	Parent Class: CodeElement Parent Class: Identifier
	Scope note: In the language codes of Parts 1, 2, 3, and 5 of ISO 639, each language identifier is composed of two or three letters.	Property Restriction: ∀ denotes.Language (lcc-lr-11)
	Source: Section 3.5, ISO 639-4	<u>Property Restriction</u> : ∀ identifies.Language (lcc-lr-12)
LanguageVariant (language variant)	EVariant (language Definition: a variation of an individual language that is sufficiently unique that it can be identified and named	
	Source: Section 3.14, ISO 639-4	
LanguageVariation (language variation)	<u>Definition</u> : continuous variation within and between individual languages	
	Note: Language variation may include change over time, space, cultural affiliation, etc.	
	Source: Section 3.13, ISO 639-4	
LivingLanguage (living language)	<u>Definition</u> : an individual language or variant in use today by some speech community	Parent Class: Language
	Source: Section 3.23, ISO 639-4	
Macrolanguage (macrolanguage)	<u>Definition</u> : a language that may be viewed in some <u>Parent Class</u> : Language circumstances as an individual language, but actually represents two or more individual languages	
	<u>Note</u> : See sections 4.1 and 4.3 of ISO 639-4 for ar extensive description of macrolanguages and how they are different from language groups.	ı
	Source: Section 3.9, ISO 639-4	
MacrolanguageIdentifier	<u>Definition</u> : a language identifier whose scope is	Parent Class: LanguageIdentifier
(macrolanguage identifier)	that of a macrolanguage Source: Section 3.7, ISO 639-3	Class Axiom: ¬ SpecialPurposeCode
	<u>500100</u> . 5001011 5.7, 150 057-5	<u>Property Restriction</u> : ∀ denotes.Macrolanguage (lcc-lr-17)
		Property Restriction: ∀ identifies.Macrolanguage (lcc-lr-16)
NaturalLanguage (natural language)	<u>Definition</u> : a language used in human communications that is not artificial in nature	Parent Class: Language
	Source: Section 3.27, ISO 639-4	
Orthography (orthography)	<u>Definition</u> : a set of conventions and rules for representing language in written form	Parent Class: Collection
	Note: The orthographic rules for a given language	

	may include rules of spelling, hyphenation, capitalization, word breaks, emphasis, and punctuation. Languages that have multiple writing systems may have distinct orthographies and scripts. Source: Section 3.27, ISO 639-4	;
RemainderGroup (remainder group)	<u>Definition</u> : a group of languages that explicitly excludes certain individual languages	Parent Class: LanguageGroup
	Source: Section 3.12, ISO 639-4	
Script (script)	<u>Definition</u> : a set of graphic characters used to represent one or more languages in writing	Parent Class: Collection
	Note: Use of multiple writing systems does not mean that multiple language identifiers are necessary for a language. ISO 639 language identifiers may be combined with script identifiers from ISO 15924 (e.g., BCP 47).	S
	Source: Section 3.17, ISO 639-4	
	<u>Definition</u> : a language identifier whose scope is	Parent Class: LanguageIdentifier
purpose code)	that of a special purpose language construct Source: Section 3.7, ISO 639-3	<u>Property Restriction</u> : ∀ denotes.SpecialPurposeLanguageConcept (lcc-lr-21)
		Property Restriction: ∀ identifies.SpecialPurposeLanguageConcep t (lcc-lr-20)
	<u>Definition</u> : a language concept introduced in ISO 639-3 to satisfy special-purpose requirements, typically to support application constraints	Parent Class: Language
	Source: Section 4.2.6, ISO 639-3	
SpokenLanguage (spoken language)	<u>Definition</u> : an individual language or language variant that is articulated through speech (oral or vocal) sounds	Parent Class: Language
	Source: Section 3.22, ISO 639-4	
StandardVariant (standard variant)	<u>Definition</u> : a language variant with a high degree of status and normalization, typically used in public discourse, centers of government and commerce	Parent Class: LanguageVariant
	Source: Section 3.15, ISO 639-4	
TerminologyCode (terminology code)	<u>Definition</u> : a language identifier whose scope is that of terminological codes	Parent Class: Alpha3Code
	Source: Section 3.7, ISO 639-3	
Transcription (transcription)	<u>Definition</u> : the representation of speech or signing in written form	;
	<u>Note</u> : The resulting text is also referred to as a transcription.	
	Source: Section 3.19, ISO 639-4	
Transliteration (transliteration)	<u>Definition</u> : the conversion of text from one script to another without loss of information	
	Note: The resulting text is also referred to as a	

	transliteration. Source: Section 3.20, ISO 639-4	
WritingSystem (writing system)	<u>Definition</u> : a system for writing a language, including the requisite script and character set <u>Source</u> : Section 3.16, ISO 639-4	Parent Class: Arrangement Property Restriction: ∃ has.Orthography (lcc-lr-22)
		Property Restriction: ∃ has.Script (lcc-lr-23)
WrittenLanguage (written language)	<u>Definition</u> : the representation of a language via a writing system, with a relatively normalized orthography	Parent Class: Language
	Source: Section 3.21, ISO 639-4	

Issue #: LCC11-24Issue #: LCC12-9

Properties

Name	Annotations	Property Axioms
denotes (denotes)	<u>Definition</u> : serves as a linguistic expression of the notion of, means	
has (has)	<u>Definition</u> : indicates that someone (or something) possesses something, as a characteristic, attribute, feature, capability, and so forth	
hasDenotation (has	<u>Definition</u> : has meaning, expresses	Parent Property: has
denotation)		<u>Inverse</u> : denotes
	<u>Definition</u> : relates a language to an earlier form (historically	Parent Property: has
form)	significant) of that same language	Domain: Language
		Range: Language
hasMember (has member)	<u>Definition</u> : relates something, typically a collection, group or organization, to some discrete thing identified as a member of it	Inverse: isMemberOf
identifies (identifies)	<u>Definition</u> : recognizes or establishes within some context	
isIdentifiedBy (is identified by)	<u>Definition</u> : has an indicator or label, that is unique within some context	Inverse: identifies
isMemberOf (is member of)	<u>Definition</u> : belongs, either individually or collectively, to a group	
hasName (has name)	<u>Definition</u> : associates a name, reference name, or appellation with an individual concept	
	Source: Section 3.4, ISO 639-3	
hasEnglishName (has English name)	<u>Definition</u> : associates a name in English with an individual concept	Parent Property: hasName
	Source: Section 3.4, ISO 639-3	

hasFrenchName (has French name)	<u>Definition</u> : associates a name in French with an individual concept	Parent Property: hasName
	Source: Section 3.4, ISO 639-3	
hasGermanName (has German name)	<u>Definition</u> : associates a name in German with an individual concept	Parent Property: hasName
hasIndigenousName (has indigenous name)	<u>Definition</u> : associates a local regional or cultural name with an individual concept	Parent Property: hasName
	Source: Section 3.4, ISO 639-3	
hasTag (has tag)	<u>Definition</u> : a unique combination of alphanumeric characters corresponding to the identifier <u>Source</u> : Section 3.4, ISO 639-3	Domain: Identifier Range: string

8.4 Ontology: ISO 639-1 Language Codes

This ontology represents the subset of the ISO 639 standard that provides the language names and actual codes for ISO 639-1, updated to reflect changes identified on the Library of Congress site as of the month and year of the versionIRI.

Issue #: LCC11-3, LCC-11LCC12-11

Table 8.4: ISO 639-1 Language Codes Ontology Metadata

Metadata Term	Value	
sm:filename	ISO639-1-LanguageCodes.rdf	
sm:fileAbbreviation	lcc-639-1	
OntologyIRI	https://www.omg.org/spec/LCC/Languages/ISO639-1-LanguageCodes/	
owl:versionIRI	https://www.omq.org/spec/LCC/ 201 9020120211101/Languages/ ISO639-1-LanguageCodes/	
sm:dependsOn	https://www.omq.org/spec/LCC/Languages/LanguageRepresentation/	
skos:changeNote	The http://www.omg.org/spec/LCC/20151101/Languages/IS0639-1-LanguageCodes.rdf version of this ontology has been revised to reflect the issues addressed by the LCC 1.0 FTF report. The codes themselves are current as of 31 July 2017, based on the US Library of Congress site.	
skos:changeNote	The http://www.omg.org/spec/LCC/20190201/Languages/IS0639-1-LanguageCodes.rdf version of this ontology is current as of 14 February 2019, based on the US Library of Congress site.	
skos:changeNote	The https://www.omg.org/spec/LCC/20211101/Languages/ISO639-2-LanguageCodes.rdf version of this ontology has been revised to incorporate recently published Library of Congress links to their URIs for the language codes, minor revisions to metadata about the languages to be in sync with the LoC site, and is	

current as of 29 October 2021.

Note that this ontology consists entirely of individuals representing the ISO 639-1 code set, language, and language codes, and therefore is not modeled herein. The contents of this ontology are considered normative, however, and are provided in machine-readable form.

8.5 Ontology: ISO 639-2 Language Codes

This ontology represents the subset of the ISO 639 standard that provides the language names and actual codes for ISO 639-2, updated to reflect changes identified on the Library of Congress site as of the month and year of the versionIRI.

Issue #: LCC11-3, LCC-11LCC12-2

Table 8.5: ISO 639-2 Language Codes Ontology Metadata

Metadata Term	Value	
sm:filename	ISO639-2-LanguageCodes.rdf	
sm:fileAbbreviation	1cc-639-2	
OntologyIRI	https://www.omg.org/spec/LCC/Languages/ISO639-2-LanguageCodes/	
owl:versionIRI	https://www.omg.org/spec/LCC/ 201 9 <u>0201</u> 20211101/Languages/IS0639-2- LanguageCodes/	
sm:dependsOn	https://www.omg.org/spec/LCC/Languages/LanguageRepresentation/	
	https://www.omg.org/spec/LCC/Languages/ISO639-1-LanguageCodes/	
skos:changeNote	The http://www.omg.org/spec/LCC/20151101/Languages/IS0639-2-LanguageCodes.rdf version of this ontology has been revised to reflect the issues addressed by the LCC 1.0 FTF report. The codes themselves are current as of 31 July 2017, based on the US Library of Congress site.	
skos:changeNote	The http://www.omg.org/spec/LCC/20190201/Languages/IS0639-2-LanguageCodes.rdf version of this ontology has been revised to reflect addition of the languages Standard Moroccan Tamazight (code zgh) and Montenegrin (code cnr). The codes themselves are current as of 14 February 2019, based on the US Library of Congress site.	
skos:changeNote	The https://www.omg.org/spec/LCC/20211101/Languages/ISO639-2-LanguageCodes.rdf version of this ontology has been revised to add a missing axiom for 'identifies' to the alpha-3 language code for the Chinese language, namely 'chi'. The codes themselves are current as of 29 October 2021, based on the US Library of Congress site.	

codes, and	his ontology consists entirely of individuals representing the ISO 639-2 code set, language, and language therefore is not modeled herein. The contents of this ontology are considered normative, however, and are machine-readable form.
9	Country Ontologies
9.1	Overview

This section defines the terms, definitions, relationships, and additional logic specified in the ontologies that make up

9.2 Module: Countries

Issue #: LCC-11LCC12-21

the Countries Module.

Table 9.1: Countries Module Metadata

Metadata Term	Value
sm:filename	AboutCountries.rdf
sm:fileAbbreviation	lcc-cty
OntologyIRI	https://www.omg.org/spec/LCC/Countries/AboutCountries/
owl:versionIRI	https://www.omg.org/spec/LCC/2021110120190901/Countries/ AboutCountries/
sm:moduleName	Countries
sm:moduleAbbreviation	LCC-CTY
sm:moduleVersion	1.0
sm:moduleAbstract	This module contains ontologies representing countries, territories, subdivisions, and other geopolitical entities commonly used in business, scientific, and government systems and applications. The main body of the module is designed to support ISO 3166 and the U.N. M49 region codes as normative a-box extensions, as well as the country element of the Language Tag specified in BCP 47 (RFC 4646, RFC 4647). It is intended to provide a systematic description of the vocabulary used for country representation in applications requiring geophysical and geopolitical concepts derived from, or in compliance with ISO 3166 and M49, including but not limited to web-based applications. It is also compatible with the GeoNames ontology, but represents only a subset of the content provided in GeoNames.

9.3 Ontology: Country Representation

The purpose of the Country Representation ontology, based on ISO 3166 and other representations of geographic regions and countries, such as the ISO Online Browsing Platform, UN M49 Region codes, SWIFT registry, UN FAO and CIA World Factbook, FIFA and International Olympics codes for countries, and GeoNames, is to provide a systematic description of the vocabulary used for country and geopolitical entity representation (based strictly on requirements for business applications, not broader geographic or political uses). A few additional properties to support geophysical coordinates, identified in the UN FAO and CIA World Factbook as well as from the well-known GeoNames ontology, have been added, but extensions to support other coding systems, such as the FAOSTAT code, have not been included.

ISO 3166 provides widely, though not universally, applicable coded representations of names of countries, dependencies, and other areas of particular geopolitical interest and their subdivisions, including:

- ISO 3166-1 (Country codes) establishes codes that represent the current names of countries, dependencies, and
 other areas of particular geopolitical interest, on the basis of lists of country names obtained from the United
 Nations.
- ISO 3166-2 (Country subdivision codes) establishes codes that represents the names of the principal administrative divisions, or similar areas, of the countries, etc. included in the ISO 3166-1 standard.
- ISO 3166-3 (Code for formerly used names of countries) establishes codes that represents non-current country names, i.e., the country names deleted from ISO 3166 since its first publication in 1974.

• The United Nations Standard Country or Area Codes for Statistical Use (M49), described at https://unstats.un.org/unsd/methodology/m49/, provides further regional classification for countries by continent, region within a continent, and sub-regions within regions that are widely used as well, and so this ontology is designed to support the M49 code set as well. M49 reuses the ISO 3166 codes for countries and some regions, and augments that with additional, broader regional codes. This ontology provides a reference model to support the first two parts of ISO 3166, along with the other coding systems mentioned above.

Issue #: LCC 11, LCC11 24LCC12-23

Table 9.2: Country Representation Ontology Metadata

	-	
Metadata Term	Value	
sm:filename	CountryRepresentation.rdf	
sm:fileAbbreviation	lcc-cr	
OntologyIRI	https://www.omg.org/spec/LCC/Countries/CountryRepresentation/	
owl:versionIRI	https://www.omg.org/spec/LCC/ 201 9 0201 20211101/Countries/ CountryRepresentation/	
sm:relatedSpecification	ISO 3166-1 Codes for the representation of names of countries and their subdivisions- Part 1: Country codes, Second edition, 2006-11-15	
	ISO 3166-2 Codes for the representation of names of countries and their subdivisions- Part 2: Country subdivision code, First edition, 1998-12-15	
	ISO 3166-3 Codes for the representation of names of countries and their subdivisions- Part 3: Code for formerly used names of countries, First edition, 1998-03-01	
sm:relatedSpecification	Food and Agriculture Organization of the United Nations, see http://www.fao.org/countryprofiles/en/	
	Society for Worldwide Interbank Financial Telecommunication (SWIFT) Online Directories, see http://www.swift.com/bsl/index.faces	
	CIA World Factbook, see https://www.cia.gov/library/publications/the-world- factbook/	
sm:dependsOn	https://www.omq.orq/spec/LCC/Languages/ LanguageRepresentation/	
skos:changeNote	The http://www.omg.org/spec/LCC/20171801/Countries/CountryRepresen tation.rdf version of this ontology was revised to loosen the range constraints on the hasName properties to enable use of language tags, as stated in the LCC 1.1 RTF report.	
skos:changeNote	The https://www.omg.org/spec/LCC/20190201/Countries/CountryRepresentation.rdf version of this ontology was revised to update metadata only, as stated in the LCC 1.2 RTF report.	

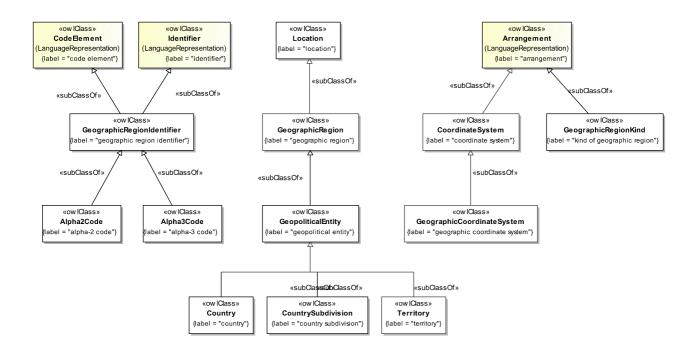


Figure 9.1 - Country Representation Class Hierarchy

Figure 9.1 provides an overview of the concepts in the Country Representation ontology, including the primary inheritance relationships.

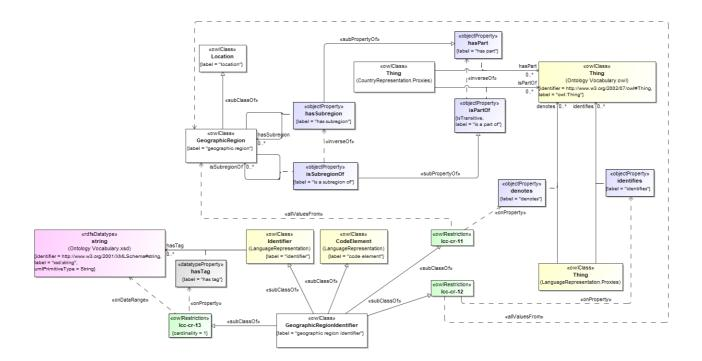


Figure 9.2 - Geographic Regions

Figure 9.2 defines a geographic region as a location that may have sub-regions and may be identified by a geographic region identifier.

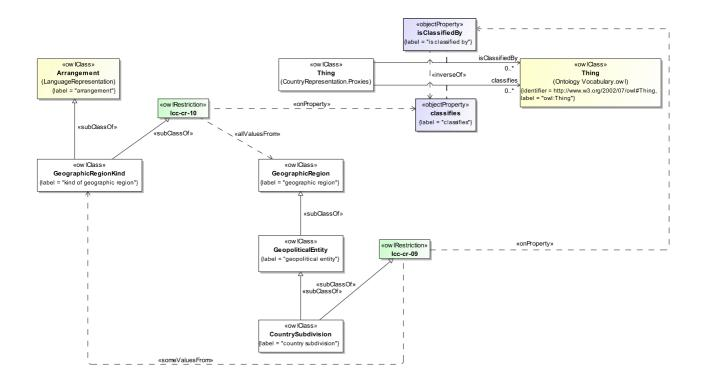


Figure 9.3 - Classifying Geographic Regions

Figure 9.3 defines a geographic region kind as an arrangement that classifies geographic regions, and shows how, specifically, a country subdivision is classified by a geographic region kind (for example, as a province, state, district, territory, or other sub-region kind).

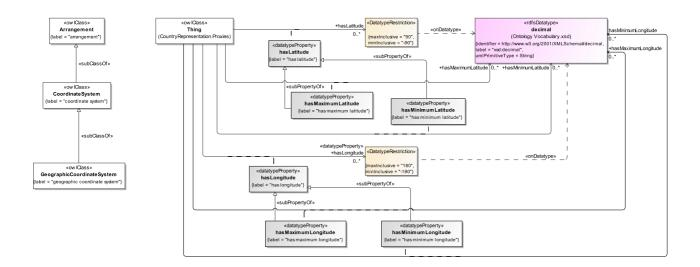


Figure 9.4 - Locations and Coordinates

Figure 9.4 defines concepts relevant to geographic coordinate systems, including properties for representation of latitude and longitude for use in mapping to geographic region descriptions that include this information, such as the CIA World Factbook and Geonames.

Issue #: LCC11-24

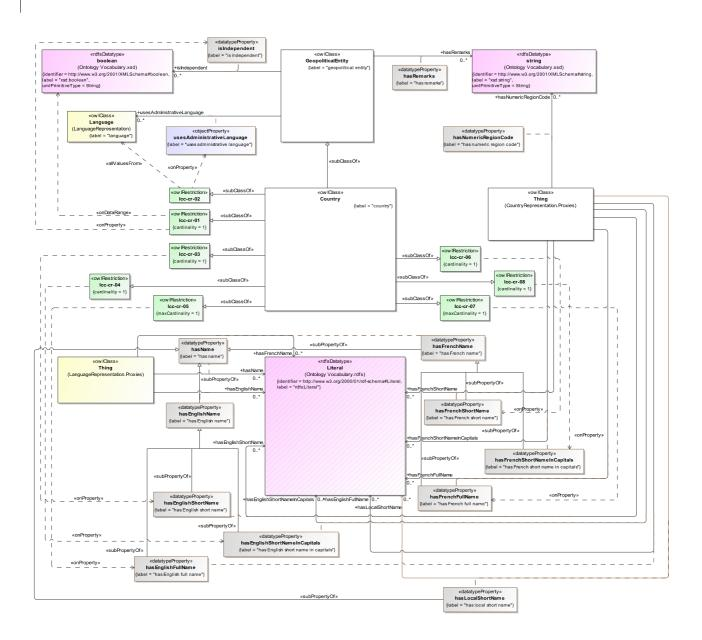


Figure 9.5 - Definition of Country

Figure 9.5 expands on the definition of a country, including constraints indicating that the some of the English and French names are required.

The detailed annotations and axioms that comprise the ontology are provided in Table 9.3, below.

Issue #: LCC11-24

Table 9.3: Country Representation Ontology Details

Classes

Name	Annotations	Class Expressions
Alpha2Code (alpha-2 code)	<u>Definition</u> : a digraph representing a country or geographic region	Parent Class: GeographicRegionIdentifier
Alpha3Code (alpha-3 code)	<u>Definition</u> : a trigraph representing a country or geographic region	Parent Class: GeographicRegionIdentifier_
CoordinateSystem (coordinate system)	<u>Definition</u> : a system that uses one or more numbers, or coordinates, to uniquely determine the position of a point or other geometric element on a planar or spherical surface	_
	Note: Without a concise definition of the coordinate system used to represent a point, it is difficult to change to a new coordinate system. Changing coordinate systems is required when integrating data from different sources into a common coordinate system.	
	Source: http://edndoc.esri.com/arcsde/9.1/general_topics/what_c oord_sys.htm	
	Source: https://en.wikipedia.org/wiki/Coordinate_system	1
Country (country)	<u>Definition</u> : a geopolitical entity representing a country of dependent territory	Property Restriction: = 1 hasEnglishShortName (lcc-cr-03) Property Restriction: ≤ 1
		hasEnglishFullName (lcc-cr-04) <u>Property Restriction</u> : = 1 hasEnglishShortNameInCapitals (lcc-cr-05)
		<u>Property Restriction</u> : = 1 hasFrenchShortName (lcc-cr-06)
		<u>Property Restriction</u> : ≤ 1 hasFrenchFullName (lcc-cr-07)
		<u>Property Restriction</u> : = 1 hasFrenchShortNameInCapitals (lcc-cr-08)
		<u>Property Restriction</u> : ∀ usesAdministrativeLanguage.Language (lcc-cr-02)
		<u>Property Restriction</u> : = 1

		isIndependent.boolean (lcc-cr-01)
CountrySubdivision (country subdivision)	<u>Definition</u> : a geopolitical entity, typically a division of a country, dependency, or other area of special geopolitical interest related to a country or other geopolitical entity	Parent Class: GeopoliticalEntity Property Restriction: ∃ isClassifiedBy.GeographicRegionKind (lcc-cr-09)
	t <u>Definition</u> : a three-dimensional reference system that locates points on the Earth's surface Note: The unit of measure is usually decimal degrees. A point has two coordinate values, latitude and longitude. Latitude and longitude measure angles. Example: The three most widely used systems for indicating point locations in the United States are (1) latitude and longitude [and optionally elevation], (2) Universal Transverse Mercator (UTM) system, and (3) State Plane Coordinate Systems (SPCS). Source: http://edndoc.esri.com/arcsde/9.1/general_topics/what_coord_sys.htm Source: https://pubs.usgs.gov/circ/1983/0878b/report.pdf	Parent Class: CoordinateSystem
GeographicRegion (geographic region)	<u>Definition</u> : an area, especially part of a country or the world having definable characteristics but not always fixed boundaries <u>Source</u> : https://en.oxforddictionaries.com/definition/region	Parent Class: Location
GeographicRegionIdentific r (geographic region identifier)	<u>Definition</u> : a string of letters assigned to a country or other geographic region for the purpose of uniquely representing it	Parent Class: CodeElement Parent Class: Identifier Property Restriction: ∀ denotes.GeographicRegion (lcc-cr-11) Property Restriction: ∀ identifies.GeographicRegion (lcc-cr-12)
GeographicRegionKind (geographic region kind)	<u>Definition</u> : a classification scheme for geographic regions, including but not limited to subdivisions of a geopolitical entity, as (noting that there may be more than one kind for a given country or other entity)	Parent Class: Arrangement Property Restriction: ∀ classifies.GeographicRegion (lcc-cr-10)
GeopoliticalEntity (geopolitical entity)	<u>Definition</u> : any country, federal province, city or other administrative unit that represents a geophysical location and has some political identity	Parent Class: GeographicRegion
Location (location)	<u>Definition</u> : a place or position in time and/or space, including a virtual place	
Territory (territory)	Definition: a geopolitical entity, typically considered an area of special geopolitical interest, related to a country or other geopolitical entity Note: Certain territories are included in the ISO 3166-2 code set without an alpha 2 or alpha 3 code. In these cases, the numeric code for the subregion may have more than 3 characters in their corresponding numeric region codes.	Parent Class: GeopoliticalEntity

Properties

Name	Annotations	Property Axioms
classifies (classifies)	<u>Definition</u> : arranges in categories according to shared characteristics	
hasPart (has part)	<u>Definition</u> : indicates any portion of something, regardless of whether the portion itself is attached to the remainder or detached; cognitively salient or arbitrarily demarcated; self-connected or disconnected; homogeneous or gerrymandered; material or immaterial; extended or unextended; spatial or temporal	
	<u>Direct source</u> : <u>Stanford Encyclopedia</u> <u>of Philosophy at</u> <u>http://plato.stanford.edu/entries/mereol</u> <u>ogy/</u>	
hasSubregion (has subregion)	designated subregion of it	rent Property: hasPart omain: GeographicRegion ange: GeographicRegion
isClassifiedBy (is classified by)	<u>Definition</u> : indicates the classifier used <u>In</u> to characterize something	verse: classifies
isPartOf (is a part of)	another thing that it is some component or portion of, regardless of how that whole-part relationship is manifested, i.e., attached to the remainder or detached; cognitively salient or arbitrarily demarcated; self-connected or disconnected; homogeneous or gerrymandered; material or immaterial; extended or unextended; spatial or temporal; the most generic part relation, reflexive, asymmetric, and transitive	operty axiom: Transitive verse: hasPart
	<u>Direct source</u> : <u>Stanford Encyclopedia</u> <u>of Philosophy at</u> <u>http://plato.stanford.edu/entries/mereol</u> <u>ogy/</u>	
isSubregionOf (is a subregion of)		urent Property: isPartOf omain: GeographicRegion ange: GeographicRegion verse: hasSubregion

isUsedBy (is used by)	<u>Definition</u> : is employed by in the process of accomplishing something	
uses (uses)	<u>Definition</u> : employs as a means of accomplishing some task or achieving some result	<u>Inverse</u> : isUsedBy
usesAdministrativeLanguage uses	Definition: relates a country or	Parent Property: uses
administrative language)	geopolitical entity to the administrative language(s) that entity	<u>Domain</u> : Country
	uses for international communications	Range: Language
hasEnglishFullName (has English full name)	<u>Definition</u> : the full name, if different from the short form of the country name, in lower case	Parent Property: hasEnglishName
hasEnglishShortName (has English short name) <u>Definition</u> : the short form of the country name, in English	Parent Property: hasEnglishName
hasEnglishShortNameInCapitals (has English short name in capitals)	<u>Definition</u> : the short form of the country name, in English (capitals)	Parent Property: hasEnglishName
hasFrenchFullName (has French full name)	<u>Definition</u> : the full name, if different from the short form of the country name, in lower case	Parent Property: hasFrenchName
hasFrenchShortName (has French short name)	<u>Definition</u> : the short form of the country name, in French	Parent Property: hasFrenchName
hasFrenchShortNameInCapitals (has French short name in captials)	<u>Definition</u> : the short form of the country name, in French (capitals)	Parent Property: hasFrenchName
hasLatitude (has latitude)	<u>Definition</u> : the angle formed by the intersection of a line perpendicular to the Earth's surface at a point and the plane of the Equator	<u>Range</u> : xsd:decimal [>= -90, <=90]
	Note: Points north of the Equator have positive latitude values, while points south have negative values. Latitude values range from minus 90 to plus 90 degrees. Lines of latitude are also called parallels because a particular value of latitude forms a circle parallel to the Equator.	
	Source: http://edndoc.esri.com/arcsde/9.1/gene ral_topics/what_coord_sys.htm	
hasLocalShortName (has local short name)	Definition: the local, regional,	Parent Property: hasName
	cultural, or indigenous short form of the country name	Range: string
hasLongitude (has longitude)	<u>Definition</u> : the angle between a plane that passes through the point and the North and South poles, and a reference plane	<=180]
	Note: The reference plane is known as the prime meridian. The most common prime meridian passes through Greenwich, United Kingdom. Other	

	examples of prime meridians in use pass through Paris and Bogota. Longitude values range from minus 180 to plus 180 degrees."	
	Source: http://edndoc.esri.com/arcsde/9.1/general_topics/what_coord_sys.htm	
hasMaximumLatitude (has maximum latitude)	<u>Definition</u> : a maximum latitude with respect to a range	Parent Property: hasLatitude Range: xsd:decimal
hasMaximumLongitude (has maximum longitude)	<u>Definition</u> : a maximum longitude with respect to a range	Parent Property: hasLongitude Range: xsd:decimal
hasMinimumLatitude (has minimum latitude)	<u>Definition</u> : a minimum latitude with respect to a range	Parent Property: hasLatitude Range: xsd:decimal
hasMinimumLongitude (has minimum longitude)	<u>Definition</u> : a minimum longitude with respect to a range	Parent Property: hasLongitude Range: xsd:decimal
hasNumericCountryRegionCode (has numeric region code)	<u>Definition</u> : a three-digit numeric code assigned to a region according to some code set	
	Note: For certain territories that do not have an alternate designation (<i>i.e.</i> country or country subdivision code in ISO 3166), the corresponding numeric code may have four digits.	
hasRemarks (has remarks)	<u>Definition</u> : remarks, such as other widely-used country names, names of geographically separated territories, and so forth	<u>Domain:</u> GeopoliticalEntity <u>Range</u> : string
isIndependent (is independent)	<u>Definition</u> : indicates whether a geopolitical entity stands alone or is part of another country from an international political perspective	<u>Domain</u> : GeopoliticalEntity <u>Range</u> : boolean

9.4 Ontology: ISO 3166-1 Country Codes

This ontology represents the subset of the ISO 3166 standard that include the actual ISO 3166-1 country codes, with the ontology and codes for the other parts of the standard represented in dependent models.

Issue #: LCC11-3, LCC-11LCC12-1

Table 9.4: ISO 3166-1 Country Codes Ontology Metadata

sm:filename	ISO3166-1-CountryCodes.rdf
sm:fileAbbreviation	lcc-3166-1
OntologyIRI	https://www.omg.org/spec/LCC/Countries/ISO3166-1-CountryCodes/
owl:versionIRI	https://www.omg.org/spec/LCC/ 201 9 0201 20211101/Countries/IS03166-1- CountryCodes/
sm:dependsOn	https://www.omg.org/spec/LCC/Languages/LanguageRepresentation/
	https://www.omg.org/spec/LCC/Languages/ISO639-1-LanguageCodes/
	https://www.omg.org/spec/LCC/Countries/CountryRepresentation/
skos:changeNote	The http://www.omg.org/spec/LCC/20151101/Countries/ISO3166-1-CountryCodes.rdf version of this ontology has been revised to reflect the issues addressed by the LCC 1.0 FTF report. The country codes and related metadata contained herein are current as of the July 2017 revision to the online code set.
skos:changeNote	The https://www.omg.org/spec/LCC/20190201/Countries/IS03166-1-CountryCodes.rdf version of this ontology has been revised to reflect the issues addressed by the LCC 1.1 RTF report. The country codes and related metadata contained herein are current as of the February 2019 revision to the online code set.
skos:changeNote	The https://www.omg.org/spec/LCC/20211101/Countries/IS03166-1-CountryCodes.rdf version of this ontology has been revised to incorporate revisions published by ISO since the LCC 1.1 specification was revised and is current as of 29 October 2021.
dct:issues	2019-02-14T00:48:51.124818+01:002021-10- 30T01:57:18.464529+02:00

Note that this ontology consists entirely of individuals representing the ISO 3166-1 code set, countries, and country codes, and therefore is not modeled herein. The contents of this ontology are considered normative, however, and are provided in machine-readable form.

Issue #: LCC11-4

There is an additional, convenience, informative ontology ISO3166-1-CountryCodes-Adjunct which allows the countries to be referenced using a URI based on their 2 character code, which is often simpler to construct from external data sources. Each such URI has an owl:sameAs link to the full official URI based on the country name.

9.5 Ontology: ISO 3166-2 Subdivision Codes

This ontology represents the subset of the ISO 3166 standard that include the actual ISO 3166-2 subdivision codes, with the ontology and codes for the other parts of the standard represented in models that this ontology depends on.

Issue #: LCC11-11LCC12-1

Table 9.5: ISO 3166-2 Subdivision Codes Ontology Metadata

Metadata Term	Value
sm:filename	ISO3166-2-SubdivisionCodes.rdf
sm:fileAbbreviation	lcc-3166-2
OntologyIRI	https://www.omg.org/spec/LCC/Countries/ISO3166-2-SubdivisionCodes/
owl:versionIRI	https://www.omg.org/spec/LCC/ 201 9 0201 20211101/Countries/IS03166-2-SubdivisionCodes/
sm:dependsOn	https://www.omg.org/spec/LCC/Languages/LanguageRepresentation/
	https://www.omg.org/spec/LCC/Languages/ISO639-1-LanguageCodes/
	https://www.omg.org/spec/LCC/Countries/CountryRepresentation/
	https://www.omg.org/spec/LCC/Countries/ISO3166-1-CountryCodes/
skos:changeNote	The http://www.omg.org/spec/LCC/20151101/Countries/ISO3166-2-SubdivisionCodes.rdf version of this ontology has been revised to reflect the issues addressed by the LCC 1.0 RTF report. The subdivision codes and related metadata contained herein are current as of the July 2017 revision to the online code set.

Note that the basic ISO 3166-2 ontology defines common code-related individuals only, and does not include any regional content. Regional content is included, by country, in the Regions sub-module. This module includes one ontology per country that submitted region codes to the United Nations / ISO in the latest release of the codes. See Table 7.2 for the structure of the URIs corresponding to the regional code ontologies and Annex B for a complete list of the namespaces and corresponding countries for which region codes are available.

Issue #: LCC11-4

There is an additional, convenience, informative ontology ISO3166-2-SubdivisionCodes-Adjunct which allows the subdivisions to be referenced using a URI based on their code, which is often simpler to construct from external data sources. Each such URI has a owl:sameAs link to the full official URI based on the subdivision name.

9.6 Ontology: Standard Country or Area Codes for Statistical Use (M49)

This ontology represents the United Nations publication 'Standard Country or Area Codes for Statistical Use' originally published as Series M, No. 49 and now commonly referred to as the M49 standard. The assignment of countries or areas to specific groupings is for statistical convenience and does not imply any assumption regarding political or other affiliation of countries or territories by the United Nations. The codes included herein are current as of the version IRI for this ontology.

Table 9.6: M49 Region Codes Ontology Metadata

Metadata Term	Value
sm:filename	UN-M49-RegionCodes.rdf
sm:fileAbbreviation	lcc-m49
OntologyIRI	https://www.omg.org/spec/LCC/Countries/UN-M49-RegionCodes/
owl:versionIRI	https://www.omg.org/spec/LCC/ 20190201 20211101/Countries/UN-M49- RegionCodes/
sm:dependsOn	https://www.omg.org/spec/LCC/Languages/LanguageRepresentation/ https://www.omg.org/spec/LCC/Countries/CountryRepresentation/ https://www.omg.org/spec/LCC/Countries/ISO3166-1-CountryCodes/
skos:changeNote	The http://www.omg.org/spec/LCC/20190201/Countries/UN-M49-RegionCodes/ version of this ontology has been revised to reflect the issues addressed by the LCC 1.1 RTF report. The country codes and related metadata contained herein are current as of the February 2019 revision to the online code set.
skos:changeNote	The https://www.omg.org/spec/LCC/20211101/Countries/UN-M49-RegionCodes/ version of this ontology has been revised to reflect changed URI for North Macedonia (code MK) made by the LCC 1.2 RTF.
dct:issued	2019-02-14T22:26:02.631805+02:00 2021-11-08T00:48:51.124818+01:00

Note that this ontology consists entirely of individuals representing the UN M49 region code set, and therefore is not modeled herein. The contents of this ontology are considered normative, however, and are provided in machine-readable form.

This page intentionally left blank.

Annex A: Deliverables

(normative)

The LCC ontologies are delivered as (1) RDF/XML and Turtle serialized OWL (normative and definitive), (2) UML XMI, serialized from UML with the ODM profiles for RDF and OWL applied (normative), (3) ODM XMI, serialized based on the ODM MOF metamodels for RDF and OWL (normative), and (4) Visual Ontology Modeler (VOM) model files, based on the VOM plug-in to MagicDraw (ancillary). If there are differences between the OWL files, ODM XMI, and UML XMI, the OWL files take precedence, followed by the UML XMI, and finally the ODM XMI.

Regardless of their form, each of the ontologies included in Languages, Countries and Codes (LCC) makes normative reference to the DCMI Dublin Core Metadata Terms [Dublin Core], W3C Simple Knowledge Organization System (SKOS) Recommendation [SKOS], and the OMG Architecture Board's Specification Metadata Recommendation [OMG AB SpecificationMetadata], which are not part of this specification.

The individual RDF/XML files are organized by module (directory), and within a given module, alphabetically by name, as shown in the URI structure for each individual OWL file. These files are UTF-8 conformant XML files that are also OWL 2 compliant, and may be examined using any text editor, XML editor, or RDF or OWL editor. They have been verified for syntactic correctness via the W3C RDF Validator and University of Manchester OWL 2 Validator. They have also been checked for logical consistency using the Pellet OWL 2 reasoner from Stardog Union (formerly Complexible, and prior to that, Clark & Parsia) as well as the HermiT OWL 2 reasoner from Oxford University. It is anticipated that the OWL ontologies will be dereference-able, together with technical documentation (HTML) from the OMG site.

This page intentionally left blank.

Annex B: ISO 3166-2 Regions

(normative)

This Annex lists the machine-readable files for country subdivisions, which are a normative part of the Languages, Countries, and Codes (LCC) specification. There is one file for each country that has subdivisions or territories as defined by ISO 3166. As stated in clause 9.5, these files are all in a module (subdirectory) called Regions, and are named according to the 2 character ISO-3166 code for the country. The files are automatically generated from the ISO 3166 XML file according to the algorithm described in Annex C.

Table B.1 lists the ontologies that contain the subdivision codes that comprise the ISO 3166-2 code set, by country, including their namespace prefix, country name, and canonical namespace.

Issue #: LCC11-11, LCC11-12LCC12-1

Table B.1: ISO 3166-2 Country Subdivision Ontologies

Namespace Prefix	Country	Namespace
lcc-3166-2- ad	Andorra	https://www.omg.org/spec/LCC/Countries/Regions/ISO3166- 2-SubdivisionCodes-AD/
lcc-3166-2- ae	United Arab Emirates	https://www.omq.org/spec/LCC/Countries/Regions/ISO3166- 2-SubdivisionCodes-AE/
lcc-3166-2- af	Afghanistan	https://www.omq.org/spec/LCC/Countries/Regions/ISO3166- 2-SubdivisionCodes-AF/
lcc-3166-2- ag	Antigua and Barbuda	https://www.omg.org/spec/LCC/Countries/Regions/ISO3166- 2-SubdivisionCodes-AG/
lcc-3166-2- al	Albania	https://www.omg.org/spec/LCC/Countries/Regions/ISO3166- 2-SubdivisionCodes-AL/
lcc-3166-2- am	Armenia	https://www.omg.org/spec/LCC/Countries/Regions/ISO3166- 2-SubdivisionCodes-AM/
lcc-3166-2- ao	Angola	https://www.omg.org/spec/LCC/Countries/Regions/ISO3166- 2-SubdivisionCodes-AO/
lcc-3166-2- ar	Argentina	https://www.omg.org/spec/LCC/Countries/Regions/ISO3166- 2-SubdivisionCodes-AR/
lcc-3166-2- as	American Samoa	https://www.omg.org/spec/LCC/Countries/Regions/ISO3166- 2-SubdivisionCodes-AS/
lcc-3166-2- at	Austria	https://www.omq.org/spec/LCC/Countries/Regions/ISO3166- 2-SubdivisionCodes-AT/
lcc-3166-2- au	Australia	https://www.omg.org/spec/LCC/Countries/Regions/ISO3166-2-SubdivisionCodes-AU/
lcc-3166-2- az	Azerbaijan	https://www.omg.org/spec/LCC/Countries/Regions/ISO3166- 2-SubdivisionCodes-AZ/
lcc-3166-2- ba	Bosnia and Herzegovina	https://www.omg.org/spec/LCC/Countries/Regions/ISO3166- 2-SubdivisionCodes-BA/
lcc-3166-2- bb	Barbados	https://www.omg.org/spec/LCC/Countries/Regions/ISO3166- 2-SubdivisionCodes-BB/
lcc-3166-2- bd	Bangladesh	https://www.omg.org/spec/LCC/Countries/Regions/ISO3166- 2-SubdivisionCodes-BD/
lcc-3166-2- be	Belgium	https://www.omg.org/spec/LCC/Countries/Regions/ISO3166- 2-SubdivisionCodes-BE/
lcc-3166-2-	Burkina Faso	https://www.omg.org/spec/LCC/Countries/Regions/ISO3166-

bf		2-SubdivisionCodes-BF/
lcc-3166-2-	Pulgaria	https://www.omg.org/spec/LCC/Countries/Regions/ISO3166-
bg	Bulgaria	2-SubdivisionCodes-BG/
lcc-3166-2- bh	Bahrain	https://www.omq.org/spec/LCC/Countries/Regions/ISO3166- 2-SubdivisionCodes-BH/
lcc-3166-2- bi	Burundi	https://www.omg.org/spec/LCC/Countries/Regions/ISO3166- 2-SubdivisionCodes-BI/
lcc-3166-2- bj	Benin	https://www.omg.org/spec/LCC/Countries/Regions/ISO3166- 2-SubdivisionCodes-BJ/
lcc-3166-2- bn	Brunei Darussalam	https://www.omq.org/spec/LCC/Countries/Regions/ISO3166- 2-SubdivisionCodes-BN/
lcc-3166-2- bo	Bolivia	https://www.omg.org/spec/LCC/Countries/Regions/ISO3166- 2-SubdivisionCodes-BO/
lcc-3166-2- bq	Bonaire, Sint Eustatius and Saba	https://www.omg.org/spec/LCC/Countries/Regions/ISO3166- 2-SubdivisionCodes-BQ/
lcc-3166-2- br	Brazil	https://www.omg.org/spec/LCC/Countries/Regions/ISO3166- 2-SubdivisionCodes-BR/
lcc-3166-2- bs	Bahamas	https://www.omq.org/spec/LCC/Countries/Regions/ISO3166-2-SubdivisionCodes-BS/
lcc-3166-2- bt	Bhutan	https://www.omg.org/spec/LCC/Countries/Regions/ISO3166- 2-SubdivisionCodes-BT/
lcc-3166-2- bw	Botswana	https://www.omg.org/spec/LCC/Countries/Regions/ISO3166- 2-SubdivisionCodes-BW/
lcc-3166-2- by	Belarus	https://www.omg.org/spec/LCC/Countries/Regions/ISO3166- 2-SubdivisionCodes-BY/
lcc-3166-2- bz	Belize	https://www.omg.org/spec/LCC/Countries/Regions/ISO3166- 2-SubdivisionCodes-BZ/
lcc-3166-2- ca	Canada	https://www.omg.org/spec/LCC/Countries/Regions/ISO3166- 2-SubdivisionCodes-CA/
lcc-3166-2- cd	Congo, Democratic Republic Of	https://www.omg.org/spec/LCC/Countries/Regions/ISO3166- 2-SubdivisionCodes-CD/
lcc-3166-2- cf	Central African Republic	https://www.omq.org/spec/LCC/Countries/Regions/ISO3166- 2-SubdivisionCodes-CF/
lcc-3166-2- cg	Congo	https://www.omg.org/spec/LCC/Countries/Regions/ISO3166- 2-SubdivisionCodes-CG/
lcc-3166-2- ch	Switzerland	https://www.omg.org/spec/LCC/Countries/Regions/ISO3166- 2-SubdivisionCodes-CH/
lcc-3166-2- ci	Côte d'Ivoire	https://www.omg.org/spec/LCC/Countries/Regions/ISO3166- 2-SubdivisionCodes-CI/
lcc-3166-2- ck	Cook Islands	https://www.omq.org/spec/LCC/Countries/Regions/ISO3166- 2-SubdivisionCodes-CK/
lcc-3166-2- cl	Chile	https://www.omq.org/spec/LCC/Countries/Regions/ISO3166- 2-SubdivisionCodes-CL/
lcc-3166-2- cm	Cameroon	https://www.omg.org/spec/LCC/Countries/Regions/ISO3166- 2-SubdivisionCodes-CM/
lcc-3166-2- cn	China	https://www.omg.org/spec/LCC/Countries/Regions/ISO3166- 2-SubdivisionCodes-CN/
lcc-3166-2- co	Colombia	https://www.omg.org/spec/LCC/Countries/Regions/ISO3166- 2-SubdivisionCodes-CO/

lcc-3166-2- (Costa Rica	https://www.omq.org/spec/LCC/Countries/Regions/ISO3166- 2-SubdivisionCodes-CR/
lcc-3166-2- (Cuba	https://www.omg.org/spec/LCC/Countries/Regions/ISO3166- 2-SubdivisionCodes-CU/
lcc-3166-2- (Cabo Verde	https://www.omq.org/spec/LCC/Countries/Regions/ISO3166- 2-SubdivisionCodes-CV/
lcc-3166-2- (Cyprus	https://www.omg.org/spec/LCC/Countries/Regions/ISO3166- 2-SubdivisionCodes-CY/
lcc-3166-2- (cz	Czechia	https://www.omq.org/spec/LCC/Countries/Regions/ISO3166- 2-SubdivisionCodes-CZ/
lcc-3166-2- (de	Germany	https://www.omg.org/spec/LCC/Countries/Regions/ISO3166- 2-SubdivisionCodes-DE/
lcc-3166-2- I	Djibouti	https://www.omg.org/spec/LCC/Countries/Regions/ISO3166- 2-SubdivisionCodes-DJ/
lcc-3166-2- I dk	Denmark	https://www.omq.orq/spec/LCC/Countries/Regions/ISO3166- 2-SubdivisionCodes-DK/
lcc-3166-2- I	Dominica	https://www.omg.org/spec/LCC/Countries/Regions/ISO3166- 2-SubdivisionCodes-DM/
lcc-3166-2- I	Dominican Republic	https://www.omg.org/spec/LCC/Countries/Regions/ISO3166- 2-SubdivisionCodes-DO/
lcc-3166-2- A	Algeria	https://www.omq.org/spec/LCC/Countries/Regions/ISO3166- 2-SubdivisionCodes-DZ/
lcc-3166-2- E	Ecuador	https://www.omg.org/spec/LCC/Countries/Regions/ISO3166- 2-SubdivisionCodes-EC/
lcc-3166-2- H	Estonia	https://www.omg.org/spec/LCC/Countries/Regions/ISO3166- 2-SubdivisionCodes-EE/
lcc-3166-2- H	Egypt	https://www.omg.org/spec/LCC/Countries/Regions/ISO3166- 2-SubdivisionCodes-EG/
lcc-3166-2- H	Eritrea	https://www.omg.org/spec/LCC/Countries/Regions/ISO3166- 2-SubdivisionCodes-ER/
lcc-3166-2- 8	Spain	https://www.omq.org/spec/LCC/Countries/Regions/ISO3166- 2-SubdivisionCodes-ES/
lcc-3166-2- E	Ethiopia	https://www.omg.org/spec/LCC/Countries/Regions/ISO3166- 2-SubdivisionCodes-ET/
lcc-3166-2- I	Finland	https://www.omg.org/spec/LCC/Countries/Regions/ISO3166- 2-SubdivisionCodes-FI/
lcc-3166-2- I	Fiji	https://www.omg.org/spec/LCC/Countries/Regions/ISO3166- 2-SubdivisionCodes-FJ/
lcc-3166-2- M	Micronesia	https://www.omg.org/spec/LCC/Countries/Regions/ISO3166- 2-SubdivisionCodes-FM/
lcc-3166-2- I	France	https://www.omg.org/spec/LCC/Countries/Regions/ISO3166- 2-SubdivisionCodes-FR/
lcc-3166-2- (Gabon	https://www.omq.org/spec/LCC/Countries/Regions/ISO3166- 2-SubdivisionCodes-GA/
gb I	United Kingdom of Great Britain and Northern Ireland	https://www.omq.org/spec/LCC/Countries/Regions/ISO3166- 2-SubdivisionCodes-GB/
lcc-3166-2- (gd	Grenada	https://www.omg.org/spec/LCC/Countries/Regions/ISO3166- 2-SubdivisionCodes-GD/
lcc-3166-2- (Georgia	https://www.omg.org/spec/LCC/Countries/Regions/ISO3166-

https://www.com.ord/spec/LCC/Countries/Regions/1803166-2-subdivisionCodes-GS/	ge		2-SubdivisionCodes-GE/
Second S		Guernsey	
Cc-3166-2- Gambia		Ghana	
		Greenland	
CC-3166-2- Guadeloupe https://www.omg.org/spec/ICC/Countries/Regions/ISO3166-2- Greece https://www.omg.org/spec/ICC/Countries/Regions/ISO3166-2- South Georgia and the gs South Sandwich Islands https://www.omg.org/spec/ICC/Countries/Regions/ISO3166-2- Guatemala https://www.omg.org/spec/ICC/Countries/Regions/ISO3166-2- Guatemala https://www.omg.org/spec/ICC/Countries/Regions/ISO3166-2- Guatemala https://www.omg.org/spec/ICC/Countries/Regions/ISO3166-2- South Sandwich Islands https://www.omg.org/spec/ICC/Countries/Regions/ISO3166-2- Guatemala https://www.omg.org/spec/ICC/Countries/Regions/ISO3166-2- South Sandwich Islands https://www.omg.org/spec/ICC/Countries/Regions/ISO3166-2- SouthivisionCodes-GS/ https://www.omg.org/spec/ICC/Countries/Regions/ISO3166-2- SouthivisionCodes-GW/ https://www.omg.org/spec/ICC/Countries/Regions/ISO3166-2- Heard Island and McDonald https://www.omg.org/spec/ICC/Countries/Regions/ISO3166-2- Heard Island and McDonald https://www.omg.org/spec/ICC/Countries/Regions/ISO3166-2- Heard Island and McDonald https://www.omg.org/spec/ICC/Countries/Regions/ISO3166-2- Honduras https://www.omg.org/spec/ICC/Countries/Regions/ISO3166-2- https://www.omg.org/spec/ICC/Countri		Gambia	
gp		Guinea	
Care		Guadeloupe	
gr 2-SubdivisionCodes-GR/ lcc-3166-2- South Georgia and the South Sandwich Islands 2-SubdivisionCodes-GS/ lcc-3166-2- Guatemala https://www.omg.org/spec/LCC/Countries/Regions/ISO3166-gw 2-SubdivisionCodes-GT/ lcc-3166-2- Guinea-Bissau https://www.omg.org/spec/LCC/Countries/Regions/ISO3166-gw 2-SubdivisionCodes-GW/ lcc-3166-2- Guyana https://www.omg.org/spec/LCC/Countries/Regions/ISO3166-gw 2-SubdivisionCodes-GW/ lcc-3166-2- Heard Island and McDonald https://www.omg.org/spec/LCC/Countries/Regions/ISO3166-gy 2-SubdivisionCodes-GW/ lcc-3166-2- Honduras https://www.omg.org/spec/LCC/Countries/Regions/ISO3166-gy-SubdivisionCodes-HM/ lcc-3166-2- Honduras https://www.omg.org/spec/LCC/Countries/Regions/ISO3166-gy-SubdivisionCodes-HM/ lcc-3166-2- Haiti https://www.omg.org/spec/LCC/Countries/Regions/ISO3166-gy-SubdivisionCodes-HM/ lcc-3166-2- Hungary https://www.omg.org/spec/LCC/Countries/Regions/ISO3166-gy-SubdivisionCodes-HT/ lcc-3166-2- Indonesia https://www.omg.org/spec/LCC/Countries/Regions/ISO3166-gy-SubdivisionCodes-HD/ lcc-3166-2- Ireland https://www.omg.org/spec/LCC/Countries/Regions/ISO3166-gy-SubdivisionCodes-HD/ lcc-3166-2- Ireland https://www.omg.org/spec/LCC/Countries/Regions/ISO3166-gy-SubdivisionCodes-HD/ lcc-3166-2- Ireland https://www.omg.org/spec/LCC/Countries/Regions/ISO3166-gy-SubdivisionCodes-HD/ lcc-3166-2- Ireland https://www.omg.org/spec/LCC/Countries/Regions/ISO3166-gy-SubdivisionCodes-HD/ lcc-3166-2- India https://www.omg.org/spec/LCC/Countries/Regions/ISO3166-gy-SubdivisionCodes-HD/ lcc-3166-2- British Indian Ocean Perritory 2-SubdivisionCodes-HD/ lcc-3166-2- Ireq https://www.omg.org/spec/LCC/Countries/Regions/ISO3166-gy-SubdivisionCodes-HD/ lcc-3166-2- Ireq https://www.omg.org/spec/LCC/Countries/Regions/ISO3166-gy-SubdivisionCodes-HD/ lcc-3166-2- Ireq https://www.omg.org/spec/LCC/Countries/Regions/ISO3166-gy-SubdivisionCodes-HD/ lcc-3166-2- Ireq https://www.omg.org/spec/LCC/Countries/Regions/ISO3166-gy-SubdivisionCodes-HD/ lcc-3166-2- Ireq https://www.omg.org/spec/LCC/Coun		Equatorial Guinea	
gs South Sandwich Islands Z-SubdivisionCodes-GS/ lcc-3166-2- Guatemala https://www.omg.org/spec/LCC/Countries/Regions/IS03166-gw https://www.omg.org/spec/LCC/Countries/Regions/IS03166-gw https://www.omg.org/spec/LCC/Countries/Regions/IS03166-gw https://www.omg.org/spec/LCC/Countries/Regions/IS03166-gy ht		Greece	
gt			
Cc-3166-2- Guyana		Guatemala	
Cc-3166-2- Hard Island and McDonald https://www.omg.org/spec/LCC/Countries/Regions/ISO3166-2-SubdivisionCodes-HM/		Guinea-Bissau	
hmIslands2-SubdivisionCodes-HM/lcc-3166-2- hnhttps://www.omq.org/spec/LCC/Countries/Regions/IS03166- 2-SubdivisionCodes-HN/lcc-3166-2- hrCroatia https://www.omq.org/spec/LCC/Countries/Regions/IS03166- 2-SubdivisionCodes-HR/lcc-3166-2- htHaiti https://www.omq.org/spec/LCC/Countries/Regions/IS03166- 2-SubdivisionCodes-HT/lcc-3166-2- huHungary https://www.omq.org/spec/LCC/Countries/Regions/IS03166- 2-SubdivisionCodes-HU/lcc-3166-2- idIndonesia 2-SubdivisionCodes-ID/lcc-3166-2- ieIreland https://www.omq.org/spec/LCC/Countries/Regions/IS03166- 2-SubdivisionCodes-IE/lcc-3166-2- i1Israel 2-SubdivisionCodes-IL/lcc-3166-2- inhttps://www.omq.org/spec/LCC/Countries/Regions/IS03166- 2-SubdivisionCodes-IN/lcc-3166-2- inBritish Indian Ocean Territoryhttps://www.omg.org/spec/LCC/Countries/Regions/IS03166- 2-SubdivisionCodes-IO/lcc-3166-2- Iraqhttps://www.omg.org/spec/LCC/Countries/Regions/IS03166- 2-SubdivisionCodes-IO/lcc-3166-2- Iraqhttps://www.omg.org/spec/LCC/Countries/Regions/IS03166- 2-SubdivisionCodes-IO/		Guyana	
hn 2-SubdivisionCodes-HN/ lcc-3166-2- Croatia https://www.omg.org/spec/LCC/Countries/Regions/ISO3166-2-SubdivisionCodes-HR/ lcc-3166-2- Haiti https://www.omg.org/spec/LCC/Countries/Regions/ISO3166-2-SubdivisionCodes-HT/ lcc-3166-2- Hungary https://www.omg.org/spec/LCC/Countries/Regions/ISO3166-2-SubdivisionCodes-HU/ lcc-3166-2- Indonesia https://www.omg.org/spec/LCC/Countries/Regions/ISO3166-2-SubdivisionCodes-ID/ lcc-3166-2- Ireland https://www.omg.org/spec/LCC/Countries/Regions/ISO3166-2-SubdivisionCodes-IE/ lcc-3166-2- Israel https://www.omg.org/spec/LCC/Countries/Regions/ISO3166-2-SubdivisionCodes-IL/ lcc-3166-2- India https://www.omg.org/spec/LCC/Countries/Regions/ISO3166-2-SubdivisionCodes-IN/ lcc-3166-2- British Indian Ocean https://www.omg.org/spec/LCC/Countries/Regions/ISO3166-2-SubdivisionCodes-IO/ lcc-3166-2- Iraq https://www.omg.org/spec/LCC/Countries/Regions/ISO3166-2-SubdivisionCodes-IO/			
hr		Honduras	
https://www.omg.org/spec/LCC/Countries/Regions/ISO3166- 2-SubdivisionCodes-HU/ lcc-3166-2- Indonesia https://www.omg.org/spec/LCC/Countries/Regions/ISO3166- id https://www.omg.org/spec/LCC/Countries/Regions/ISO3166- id https://www.omg.org/spec/LCC/Countries/Regions/ISO3166- ie https://www.omg.org/spec/LCC/Countries/Regions/ISO3166- ie https://www.omg.org/spec/LCC/Countries/Regions/ISO3166- il https://www.omg.org/spec/LCC/Countries/Regions/ISO3166- il https://www.omg.org/spec/LCC/Countries/Regions/ISO3166- in https://www.omg.org/spec/LCC/Countries/Regions/ISO3166- in https://www.omg.org/spec/LCC/Countries/Regions/ISO3166- 2-SubdivisionCodes-IN/ lcc-3166-2- British Indian Ocean https://www.omg.org/spec/LCC/Countries/Regions/ISO3166- 2-SubdivisionCodes-IO/ lcc-3166-2- Iraq https://www.omg.org/spec/LCC/Countries/Regions/ISO3166-		Croatia	
hu 2-SubdivisionCodes-HU/ lcc-3166-2- Indonesia https://www.omg.org/spec/LCC/Countries/Regions/ISO3166- id 2-SubdivisionCodes-ID/ lcc-3166-2- Ireland https://www.omg.org/spec/LCC/Countries/Regions/ISO3166- ie 2-SubdivisionCodes-IE/ lcc-3166-2- Israel https://www.omg.org/spec/LCC/Countries/Regions/ISO3166- il 2-SubdivisionCodes-IL/ lcc-3166-2- India https://www.omg.org/spec/LCC/Countries/Regions/ISO3166- in 2-SubdivisionCodes-IN/ lcc-3166-2- British Indian Ocean https://www.omg.org/spec/LCC/Countries/Regions/ISO3166- io Territory 2-SubdivisionCodes-IO/ lcc-3166-2- Iraq https://www.omg.org/spec/LCC/Countries/Regions/ISO3166-		Haiti	
id 2-SubdivisionCodes-ID/ lcc-3166-2- Ireland https://www.omg.org/spec/LCC/Countries/Regions/ISO3166- ie 2-SubdivisionCodes-IE/ lcc-3166-2- Israel https://www.omg.org/spec/LCC/Countries/Regions/ISO3166- il 2-SubdivisionCodes-IL/ lcc-3166-2- India https://www.omg.org/spec/LCC/Countries/Regions/ISO3166- in 2-SubdivisionCodes-IN/ lcc-3166-2- British Indian Ocean https://www.omg.org/spec/LCC/Countries/Regions/ISO3166- 2-SubdivisionCodes-IO/ lcc-3166-2- Iraq https://www.omg.org/spec/LCC/Countries/Regions/ISO3166-		Hungary	
ie Co-3166-2- Israel https://www.omg.org/spec/LCC/Countries/Regions/ISO3166- 2-SubdivisionCodes-IL/		Indonesia	
il 2-SubdivisionCodes-IL/ lcc-3166-2- India https://www.omq.org/spec/LCC/Countries/Regions/ISO3166- in 2-SubdivisionCodes-IN/ lcc-3166-2- British Indian Ocean https://www.omg.org/spec/LCC/Countries/Regions/ISO3166- io Territory 2-SubdivisionCodes-IO/ lcc-3166-2- Iraq https://www.omg.org/spec/LCC/Countries/Regions/ISO3166-		Ireland	
in 2-SubdivisionCodes-IN/ lcc-3166-2- British Indian Ocean https://www.omg.org/spec/LCC/Countries/Regions/ISO3166- io Territory 2-SubdivisionCodes-IO/ lcc-3166-2- Iraq https://www.omg.org/spec/LCC/Countries/Regions/ISO3166-		Israel	
io Territory 2-SubdivisionCodes-IO/ lcc-3166-2- Iraq https://www.omg.org/spec/LCC/Countries/Regions/ISO3166-		India	
		Iraq	
lcc-3166-2- Iran https://www.omg.org/spec/LCC/Countries/Regions/IS03166- ir https://www.omg.org/spec/LCC/Countries/Regions/IS03166-		Iran	

Tceland	https://www.omg.org/spec/LCC/Countries/Regions/ISO3166-
rectand	2-SubdivisionCodes-IS/
Italy	https://www.omg.org/spec/LCC/Countries/Regions/ISO3166- 2-SubdivisionCodes-IT/
Jamaica	https://www.omg.org/spec/LCC/Countries/Regions/ISO3166- 2-SubdivisionCodes-JM/
Jordan	https://www.omg.org/spec/LCC/Countries/Regions/ISO3166- 2-SubdivisionCodes-JO/
Japan	https://www.omg.org/spec/LCC/Countries/Regions/ISO3166- 2-SubdivisionCodes-JP/
Kenya	https://www.omg.org/spec/LCC/Countries/Regions/ISO3166- 2-SubdivisionCodes-KE/
Kyrgyzstan	https://www.omg.org/spec/LCC/Countries/Regions/ISO3166- 2-SubdivisionCodes-KG/
Cambodia	https://www.omq.orq/spec/LCC/Countries/Regions/ISO3166-2-SubdivisionCodes-KH/
Kiribati	https://www.omg.org/spec/LCC/Countries/Regions/ISO3166- 2-SubdivisionCodes-KI/
Comoros	https://www.omg.org/spec/LCC/Countries/Regions/ISO3166-
Saint Kitts and Nevis	2-SubdivisionCodes-KM/ https://www.omg.org/spec/LCC/Countries/Regions/ISO3166-
Korea. Democratic Peoples	2-SubdivisionCodes-KN/ https://www.omg.org/spec/LCC/Countries/Regions/ISO3166-
Republic Of	2-SubdivisionCodes-KP/
Korea, Republic Of	https://www.omg.org/spec/LCC/Countries/Regions/ISO3166- 2-SubdivisionCodes-KR/
Kuwait	https://www.omg.org/spec/LCC/Countries/Regions/ISO3166- 2-SubdivisionCodes-KW/
Cayman Islands	https://www.omg.org/spec/LCC/Countries/Regions/ISO3166- 2-SubdivisionCodes-KY/
Kazakhstan	https://www.omg.org/spec/LCC/Countries/Regions/ISO3166- 2-SubdivisionCodes-KZ/
Lao People's Democratic Republic	https://www.omg.org/spec/LCC/Countries/Regions/ISO3166- 2-SubdivisionCodes-LA/
Lebanon	https://www.omg.org/spec/LCC/Countries/Regions/ISO3166- 2-SubdivisionCodes-LB/
Saint Lucia	https://www.omg.org/spec/LCC/Countries/Regions/ISO3166- 2-SubdivisionCodes-LC/
Liechtenstein	https://www.omg.org/spec/LCC/Countries/Regions/ISO3166- 2-SubdivisionCodes-LI/
Sri Lanka	https://www.omg.org/spec/LCC/Countries/Regions/ISO3166- 2-SubdivisionCodes-LK/
Liberia	https://www.omg.org/spec/LCC/Countries/Regions/ISO3166- 2-SubdivisionCodes-LR/
Lesotho	https://www.omg.org/spec/LCC/Countries/Regions/ISO3166- 2-SubdivisionCodes-LS/
Lithuania	https://www.omg.org/spec/LCC/Countries/Regions/ISO3166- 2-SubdivisionCodes-LT/
	Jamaica Jordan Japan Kenya Kyrgyzstan Cambodia Kiribati Comoros Saint Kitts and Nevis Korea, Democratic Peoples Republic Of Korea, Republic Of Kuwait Cayman Islands Kazakhstan Lao People's Democratic Republic Lebanon Saint Lucia Liechtenstein Sri Lanka Liberia Lesotho

lu		2-SubdivisionCodes-LU/
lcc-3166-2- lv	Latvia	https://www.omq.org/spec/LCC/Countries/Regions/ISO3166- 2-SubdivisionCodes-LV/
lcc-3166-2- ly	Libya	https://www.omq.org/spec/LCC/Countries/Regions/ISO3166- 2-SubdivisionCodes-LY/
lcc-3166-2- ma	Morocco	https://www.omg.org/spec/LCC/Countries/Regions/ISO3166- 2-SubdivisionCodes-MA/
lcc-3166-2- mc	Monaco	https://www.omg.org/spec/LCC/Countries/Regions/ISO3166- 2-SubdivisionCodes-MC/
lcc-3166-2- md	Moldova	https://www.omq.org/spec/LCC/Countries/Regions/ISO3166- 2-SubdivisionCodes-MD/
lcc-3166-2- me	Montenegro	https://www.omq.org/spec/LCC/Countries/Regions/ISO3166- 2-SubdivisionCodes-ME/
lcc-3166-2- mf	Saint Martin	https://www.omq.org/spec/LCC/Countries/Regions/ISO3166- 2-SubdivisionCodes-MF/
lcc-3166-2- mg	Madagascar	https://www.omg.org/spec/LCC/Countries/Regions/ISO3166- 2-SubdivisionCodes-MG/
lcc-3166-2- mh	Marshall Islands	https://www.omg.org/spec/LCC/Countries/Regions/ISO3166- 2-SubdivisionCodes-MH/
lcc-3166-2- mk	North_Macedonia	https://www.omg.org/spec/LCC/Countries/Regions/ISO3166- 2-SubdivisionCodes-MK/
lcc-3166-2- ml	Mali	https://www.omg.org/spec/LCC/Countries/Regions/ISO3166- 2-SubdivisionCodes-ML/
lcc-3166-2- mm	Myanmar	https://www.omg.org/spec/LCC/Countries/Regions/ISO3166- 2-SubdivisionCodes-MM/
lcc-3166-2- mn	Mongolia	https://www.omq.org/spec/LCC/Countries/Regions/ISO3166- 2-SubdivisionCodes-MN/
lcc-3166-2- mp	Northern Mariana Islands	https://www.omq.org/spec/LCC/Countries/Regions/ISO3166- 2-SubdivisionCodes-MP/
lcc-3166-2- mr	Mauritania	https://www.omg.org/spec/LCC/Countries/Regions/ISO3166- 2-SubdivisionCodes-MR/
lcc-3166-2- mt	Malta	https://www.omq.org/spec/LCC/Countries/Regions/ISO3166- 2-SubdivisionCodes-MT/
lcc-3166-2- mu	Mauritius	https://www.omq.org/spec/LCC/Countries/Regions/ISO3166- 2-SubdivisionCodes-MU/
lcc-3166-2- mv	Maldives	https://www.omq.org/spec/LCC/Countries/Regions/ISO3166- 2-SubdivisionCodes-MV/
lcc-3166-2- mw	Malawi	https://www.omq.org/spec/LCC/Countries/Regions/ISO3166- 2-SubdivisionCodes-MW/
lcc-3166-2- mx	Mexico	https://www.omq.org/spec/LCC/Countries/Regions/ISO3166- 2-SubdivisionCodes-MX/
lcc-3166-2- my	Malaysia	https://www.omq.org/spec/LCC/Countries/Regions/ISO3166- 2-SubdivisionCodes-MY/
lcc-3166-2- mz	Mozambique	https://www.omg.org/spec/LCC/Countries/Regions/ISO3166- 2-SubdivisionCodes-MZ/
lcc-3166-2- na	Namibia	https://www.omq.org/spec/LCC/Countries/Regions/ISO3166- 2-SubdivisionCodes-NA/
lcc-3166-2- nc	New Caledonia	https://www.omq.org/spec/LCC/Countries/Regions/ISO3166- 2-SubdivisionCodes-NC/

lcc-3166-2- ne	Niger	https://www.omq.org/spec/LCC/Countries/Regions/ISO3166- 2-SubdivisionCodes-NE/
lcc-3166-2- ng	Nigeria	https://www.omq.org/spec/LCC/Countries/Regions/ISO3166- 2-SubdivisionCodes-NG/
lcc-3166-2- ni	Nicaragua	https://www.omq.org/spec/LCC/Countries/Regions/ISO3166- 2-SubdivisionCodes-NI/
lcc-3166-2- nl	Netherlands	https://www.omq.org/spec/LCC/Countries/Regions/ISO3166- 2-SubdivisionCodes-NL/
lcc-3166-2- no	Norway	https://www.omq.org/spec/LCC/Countries/Regions/ISO3166- 2-SubdivisionCodes-NO/
lcc-3166-2- np	Nepal	https://www.omg.org/spec/LCC/Countries/Regions/ISO3166- 2-SubdivisionCodes-NP/
lcc-3166-2- nr	Nauru	https://www.omg.org/spec/LCC/Countries/Regions/ISO3166- 2-SubdivisionCodes-NR/
lcc-3166-2- nz	New Zealand	https://www.omq.org/spec/LCC/Countries/Regions/ISO3166- 2-SubdivisionCodes-NZ/
lcc-3166-2- om	Oman	https://www.omg.org/spec/LCC/Countries/Regions/ISO3166- 2-SubdivisionCodes-OM/
lcc-3166-2- pa	Panama	https://www.omg.org/spec/LCC/Countries/Regions/ISO3166- 2-SubdivisionCodes-PA/
lcc-3166-2- pe	Peru	https://www.omq.orq/spec/LCC/Countries/Regions/ISO3166- 2-SubdivisionCodes-PE/
lcc-3166-2- pf	French Polynesia	https://www.omq.orq/spec/LCC/Countries/Regions/ISO3166- 2-SubdivisionCodes-PF/
lcc-3166-2- pg	Papua New Guinea	https://www.omg.org/spec/LCC/Countries/Regions/ISO3166- 2-SubdivisionCodes-PG/
lcc-3166-2- ph	Philippines	https://www.omg.org/spec/LCC/Countries/Regions/ISO3166- 2-SubdivisionCodes-PH/
lcc-3166-2- pk	Pakistan	https://www.omq.orq/spec/LCC/Countries/Regions/ISO3166- 2-SubdivisionCodes-PK/
lcc-3166-2- pl	Poland	https://www.omq.orq/spec/LCC/Countries/Regions/ISO3166- 2-SubdivisionCodes-PL/
lcc-3166-2- pm	Saint Pierre and Miquelon	https://www.omg.org/spec/LCC/Countries/Regions/ISO3166- 2-SubdivisionCodes-PM/
lcc-3166-2- pn	Pitcairn	https://www.omg.org/spec/LCC/Countries/Regions/ISO3166- 2-SubdivisionCodes-PN/
lcc-3166-2- ps	Palestine	https://www.omq.org/spec/LCC/Countries/Regions/ISO3166- 2-SubdivisionCodes-PS/
lcc-3166-2- pt	Portugal	https://www.omg.org/spec/LCC/Countries/Regions/ISO3166- 2-SubdivisionCodes-PT/
lcc-3166-2- pw	Palau	https://www.omg.org/spec/LCC/Countries/Regions/ISO3166- 2-SubdivisionCodes-PW/
lcc-3166-2- py	Paraguay	https://www.omq.orq/spec/LCC/Countries/Regions/ISO3166- 2-SubdivisionCodes-PY/
lcc-3166-2- qa	Qatar	https://www.omq.org/spec/LCC/Countries/Regions/ISO3166- 2-SubdivisionCodes-QA/
lcc-3166-2- ro	Romania	https://www.omq.org/spec/LCC/Countries/Regions/ISO3166- 2-SubdivisionCodes-RO/

lcc-3166-2- rs	Serbia	https://www.omg.org/spec/LCC/Countries/Regions/ISO3166- 2-SubdivisionCodes-RS/
lcc-3166-2- ru	Russian Federation	https://www.omg.org/spec/LCC/Countries/Regions/ISO3166- 2-SubdivisionCodes-RU/
lcc-3166-2- rw	Rwanda	https://www.omq.org/spec/LCC/Countries/Regions/ISO3166- 2-SubdivisionCodes-RW/
lcc-3166-2- sa	Saudi Arabia	https://www.omq.org/spec/LCC/Countries/Regions/ISO3166- 2-SubdivisionCodes-SA/
lcc-3166-2- sb	Solomon Islands	https://www.omq.org/spec/LCC/Countries/Regions/ISO3166- 2-SubdivisionCodes-SB/
lcc-3166-2- sc	Seychelles	https://www.omg.org/spec/LCC/Countries/Regions/ISO3166- 2-SubdivisionCodes-SC/
lcc-3166-2- sd	Sudan	https://www.omg.org/spec/LCC/Countries/Regions/ISO3166- 2-SubdivisionCodes-SD/
lcc-3166-2- se		https://www.omq.org/spec/LCC/Countries/Regions/ISO3166- 2-SubdivisionCodes-SE/
lcc-3166-2- sg	Singapore	https://www.omg.org/spec/LCC/Countries/Regions/ISO3166- 2-SubdivisionCodes-SG/
lcc-3166-2- sh	Saint Helena, Ascension and Tristan da Cunha	https://www.omg.org/spec/LCC/Countries/Regions/ISO3166- 2-SubdivisionCodes-SH/
lcc-3166-2- si	Slovenia	https://www.omg.org/spec/LCC/Countries/Regions/ISO3166- 2-SubdivisionCodes-SI/
lcc-3166-2- sj	Svalbard and Jan Mayen	https://www.omq.org/spec/LCC/Countries/Regions/ISO3166- 2-SubdivisionCodes-SJ/
lcc-3166-2- sk	Slovakia	https://www.omg.org/spec/LCC/Countries/Regions/ISO3166- 2-SubdivisionCodes-SK/
lcc-3166-2- sl	Sierra Leone	https://www.omq.org/spec/LCC/Countries/Regions/ISO3166- 2-SubdivisionCodes-SL/
lcc-3166-2- sm		https://www.omq.org/spec/LCC/Countries/Regions/ISO3166- 2-SubdivisionCodes-SM/
lcc-3166-2- sn	Senegal	https://www.omq.org/spec/LCC/Countries/Regions/ISO3166- 2-SubdivisionCodes-SN/
lcc-3166-2- so	Somalia	https://www.omq.org/spec/LCC/Countries/Regions/ISO3166- 2-SubdivisionCodes-SO/
lcc-3166-2- sr		https://www.omq.org/spec/LCC/Countries/Regions/ISO3166- 2-SubdivisionCodes-SR/
lcc-3166-2- ss	South Sudan	https://www.omg.org/spec/LCC/Countries/Regions/ISO3166- 2-SubdivisionCodes-SS/
lcc-3166-2- st	Sao Tome and Principe	https://www.omg.org/spec/LCC/Countries/Regions/ISO3166- 2-SubdivisionCodes-ST/
lcc-3166-2- sv	El Salvador	https://www.omg.org/spec/LCC/Countries/Regions/ISO3166- 2-SubdivisionCodes-SV/
lcc-3166-2- sy	Syrian Arab Republic	https://www.omg.org/spec/LCC/Countries/Regions/ISO3166- 2-SubdivisionCodes-SY/
lcc-3166-2- sz	Eswatini	https://www.omq.org/spec/LCC/Countries/Regions/ISO3166- 2-SubdivisionCodes-SZ/
lcc-3166-2- tc	Turks and Caicos Islands	https://www.omq.org/spec/LCC/Countries/Regions/ISO3166- 2-SubdivisionCodes-TC/

lcc-3166-2- td	Chad	https://www.omg.org/spec/LCC/Countries/Regions/ISO3166-2-SubdivisionCodes-TD/
lcc-3166-2- tf	French Southern Territories	https://www.omg.org/spec/LCC/Countries/Regions/ISO3166- 2-SubdivisionCodes-TF/
lcc-3166-2- tg	Togo	https://www.omg.org/spec/LCC/Countries/Regions/ISO3166- 2-SubdivisionCodes-TG/
lcc-3166-2- th	Thailand	https://www.omg.org/spec/LCC/Countries/Regions/ISO3166- 2-SubdivisionCodes-TH/
lcc-3166-2- tj	Tajikistan	https://www.omg.org/spec/LCC/Countries/Regions/ISO3166- 2-SubdivisionCodes-TJ/
lcc-3166-2- tl	Timor-Leste	https://www.omg.org/spec/LCC/Countries/Regions/ISO3166- 2-SubdivisionCodes-TL/
lcc-3166-2- tm	Turkmenistan	https://www.omg.org/spec/LCC/Countries/Regions/ISO3166- 2-SubdivisionCodes-TM/
lcc-3166-2- tn	Tunisia	https://www.omg.org/spec/LCC/Countries/Regions/ISO3166- 2-SubdivisionCodes-TN/
lcc-3166-2- to	Tonga	https://www.omg.org/spec/LCC/Countries/Regions/ISO3166- 2-SubdivisionCodes-TO/
lcc-3166-2- tr	Turkey	https://www.omg.org/spec/LCC/Countries/Regions/ISO3166- 2-SubdivisionCodes-TR/
lcc-3166-2- tt	Trinidad and Tobago	https://www.omg.org/spec/LCC/Countries/Regions/ISO3166- 2-SubdivisionCodes-TT/
lcc-3166-2- tv	Tuvalu	https://www.omg.org/spec/LCC/Countries/Regions/ISO3166- 2-SubdivisionCodes-TV/
lcc-3166-2- tw	Taiwan	https://www.omg.org/spec/LCC/Countries/Regions/ISO3166- 2-SubdivisionCodes-TW/
lcc-3166-2- tz	Tanzania	https://www.omg.org/spec/LCC/Countries/Regions/ISO3166- 2-SubdivisionCodes-TZ/
lcc-3166-2- ua	Ukraine	https://www.omq.org/spec/LCC/Countries/Regions/ISO3166- 2-SubdivisionCodes-UA/
lcc-3166-2- ug	Uganda	https://www.omq.org/spec/LCC/Countries/Regions/ISO3166- 2-SubdivisionCodes-UG/
lcc-3166-2- um	United States Minor Outlying Islands	https://www.omg.org/spec/LCC/Countries/Regions/ISO3166- 2-SubdivisionCodes-UM/
lcc-3166-2- us	United States of America	https://www.omg.org/spec/LCC/Countries/Regions/ISO3166- 2-SubdivisionCodes-US/
lcc-3166-2- uy	Uruguay	https://www.omq.orq/spec/LCC/Countries/Regions/ISO3166- 2-SubdivisionCodes-UY/
lcc-3166-2- uz	Uzbekistan	https://www.omg.org/spec/LCC/Countries/Regions/ISO3166- 2-SubdivisionCodes-UZ/
lcc-3166-2- vc	Saint Vincent and the Grenadines	https://www.omg.org/spec/LCC/Countries/Regions/ISO3166- 2-SubdivisionCodes-VC/
lcc-3166-2- ve	Venezuela	https://www.omq.orq/spec/LCC/Countries/Regions/ISO3166- 2-SubdivisionCodes-VE/
lcc-3166-2- vg	Virgin Islands, British	https://www.omq.org/spec/LCC/Countries/Regions/ISO3166- 2-SubdivisionCodes-VG/
lcc-3166-2- vi	Virgin Islands, US	https://www.omg.org/spec/LCC/Countries/Regions/ISO3166- 2-SubdivisionCodes-VI/

lcc-3166-2- vn	Viet Nam	https://www.omg.org/spec/LCC/Countries/Regions/ISO3166- 2-SubdivisionCodes-VN/
lcc-3166-2- vu	Vanuatu	https://www.omq.org/spec/LCC/Countries/Regions/ISO3166- 2-SubdivisionCodes-VU/
lcc-3166-2- wf	Wallis and Futuna	https://www.omq.orq/spec/LCC/Countries/Regions/ISO3166- 2-SubdivisionCodes-WF/
lcc-3166-2- ws	Samoa	https://www.omq.org/spec/LCC/Countries/Regions/ISO3166- 2-SubdivisionCodes-WS/
lcc-3166-2- ye	Yemen	https://www.omq.orq/spec/LCC/Countries/Regions/ISO3166- 2-SubdivisionCodes-YE/
lcc-3166-2- za	South Africa	https://www.omg.org/spec/LCC/Countries/Regions/ISO3166- 2-SubdivisionCodes-ZA/
lcc-3166-2- zm	Zambia	https://www.omg.org/spec/LCC/Countries/Regions/ISO3166- 2-SubdivisionCodes-ZM/
lcc-3166-2- zw	Zimbabwe	https://www.omq.orq/spec/LCC/Countries/Regions/ISO3166- 2-SubdivisionCodes-ZW/

<u>Issue #: LCC12-15</u>

The following list is of the OWL files corresponding to the namespaces listed in Table B.1, above, which are in RDF/XML and Turtle format. They are also provided in ODM XMI format. The Turtle files have the same names with a file extension of '.ttl.' The ODM XMI files have the same names with a file extension of '.xmi.'

ISO3166-2-SubdivisionCodes-AD.rdf ISO3166-2-SubdivisionCodes-AE.rdf ISO3166-2-SubdivisionCodes-AF.rdf ISO3166-2-SubdivisionCodes-AG.rdf ISO3166-2-SubdivisionCodes-AL.rdf ISO3166-2-SubdivisionCodes-AM.rdf ISO3166-2-SubdivisionCodes-AO.rdf ISO3166-2-SubdivisionCodes-AR.rdf ISO3166-2-SubdivisionCodes-AS.rdf ISO3166-2-SubdivisionCodes-AT.rdf ISO3166-2-SubdivisionCodes-AU.rdf ISO3166-2-SubdivisionCodes-AZ.rdf ISO3166-2-SubdivisionCodes-BA.rdf ISO3166-2-SubdivisionCodes-BB.rdf ISO3166-2-SubdivisionCodes-BD.rdf ISO3166-2-SubdivisionCodes-BE.rdf ISO3166-2-SubdivisionCodes-BF.rdf ISO3166-2-SubdivisionCodes-BG.rdf ISO3166-2-SubdivisionCodes-BH.rdf ISO3166-2-SubdivisionCodes-BI.rdf ISO3166-2-SubdivisionCodes-BJ.rdf ISO3166-2-SubdivisionCodes-BN.rdf ISO3166-2-SubdivisionCodes-BO.rdf ISO3166-2-SubdivisionCodes-BQ.rdf ISO3166-2-SubdivisionCodes-BR.rdf ISO3166-2-SubdivisionCodes-BS.rdf ISO3166-2-SubdivisionCodes-BT.rdf ISO3166-2-SubdivisionCodes-BW.rdf ISO3166-2-SubdivisionCodes-BY.rdf ISO3166-2-SubdivisionCodes-BZ.rdf ISO3166-2-SubdivisionCodes-CA.rdf ISO3166-2-SubdivisionCodes-CD.rdf ISO3166-2-SubdivisionCodes-CF.rdf ISO3166-2-SubdivisionCodes-CG.rdf

ISO3166-2-SubdivisionCodes-CH.rdf ISO3166-2-SubdivisionCodes-CI.rdf ISO3166-2-SubdivisionCodes-CK.rdf ISO3166-2-SubdivisionCodes-CL.rdf ISO3166-2-SubdivisionCodes-CM.rdf ISO3166-2-SubdivisionCodes-CN.rdf ISO3166-2-SubdivisionCodes-CO.rdf ISO3166-2-SubdivisionCodes-CR.rdf ISO3166-2-SubdivisionCodes-CU.rdf ISO3166-2-SubdivisionCodes-CV.rdf ISO3166-2-SubdivisionCodes-CY.rdf ISO3166-2-SubdivisionCodes-CZ.rdf ISO3166-2-SubdivisionCodes-DE.rdf ISO3166-2-SubdivisionCodes-DJ.rdf ISO3166-2-SubdivisionCodes-DK.rdf ISO3166-2-SubdivisionCodes-DM.rdf ISO3166-2-SubdivisionCodes-DO.rdf ISO3166-2-SubdivisionCodes-DZ.rdf ISO3166-2-SubdivisionCodes-EC.rdf ISO3166-2-SubdivisionCodes-EE.rdf ISO3166-2-SubdivisionCodes-EG.rdf ISO3166-2-SubdivisionCodes-ER.rdf ISO3166-2-SubdivisionCodes-ES.rdf ISO3166-2-SubdivisionCodes-ET.rdf ISO3166-2-SubdivisionCodes-FI.rdf ISO3166-2-SubdivisionCodes-FJ.rdf ISO3166-2-SubdivisionCodes-FM.rdf ISO3166-2-SubdivisionCodes-FR.rdf ISO3166-2-SubdivisionCodes-GA.rdf ISO3166-2-SubdivisionCodes-GB.rdf ISO3166-2-SubdivisionCodes-GD.rdf ISO3166-2-SubdivisionCodes-GE.rdf ISO3166-2-SubdivisionCodes-GG.rdf ISO3166-2-SubdivisionCodes-GH.rdf

ISO3166-2-SubdivisionCodes-GL.rdf ISO3166-2-SubdivisionCodes-GM.rdf ISO3166-2-SubdivisionCodes-GN.rdf ISO3166-2-SubdivisionCodes-GP.rdf ISO3166-2-SubdivisionCodes-GQ.rdf ISO3166-2-SubdivisionCodes-GR.rdf ISO3166-2-SubdivisionCodes-GS.rdf ISO3166-2-SubdivisionCodes-GT.rdf ISO3166-2-SubdivisionCodes-GW.rdf ISO3166-2-SubdivisionCodes-GY.rdf ISO3166-2-SubdivisionCodes-HM.rdf ISO3166-2-SubdivisionCodes-HN.rdf ISO3166-2-SubdivisionCodes-HR.rdf ISO3166-2-SubdivisionCodes-HT.rdf ISO3166-2-SubdivisionCodes-HU.rdf ISO3166-2-SubdivisionCodes-ID.rdf ISO3166-2-SubdivisionCodes-IE.rdf ISO3166-2-SubdivisionCodes-IL.rdf ISO3166-2-SubdivisionCodes-IN.rdf ISO3166-2-SubdivisionCodes-IO.rdf ISO3166-2-SubdivisionCodes-IQ.rdf ISO3166-2-SubdivisionCodes-IR.rdf ISO3166-2-SubdivisionCodes-IS.rdf ISO3166-2-SubdivisionCodes-IT.rdf ISO3166-2-SubdivisionCodes-JM.rdf ISO3166-2-SubdivisionCodes-JO.rdf ISO3166-2-SubdivisionCodes-JP.rdf ISO3166-2-SubdivisionCodes-KE.rdf ISO3166-2-SubdivisionCodes-KG.rdf ISO3166-2-SubdivisionCodes-KH.rdf ISO3166-2-SubdivisionCodes-KI.rdf ISO3166-2-SubdivisionCodes-KM.rdf ISO3166-2-SubdivisionCodes-KN.rdf ISO3166-2-SubdivisionCodes-KP.rdf

ISO3166-2-SubdivisionCodes-KR.rdf ISO3166-2-SubdivisionCodes-KW.rdf ISO3166-2-SubdivisionCodes-KY.rdf ISO3166-2-SubdivisionCodes-KZ.rdf ISO3166-2-SubdivisionCodes-LA.rdf ISO3166-2-SubdivisionCodes-LB.rdf ISO3166-2-SubdivisionCodes-LC.rdf ISO3166-2-SubdivisionCodes-LI.rdf ISO3166-2-SubdivisionCodes-LK.rdf ISO3166-2-SubdivisionCodes-LR.rdf ISO3166-2-SubdivisionCodes-LS.rdf ISO3166-2-SubdivisionCodes-LT.rdf ISO3166-2-SubdivisionCodes-LU.rdf ISO3166-2-SubdivisionCodes-LV.rdf ISO3166-2-SubdivisionCodes-LY.rdf ISO3166-2-SubdivisionCodes-MA.rdf ISO3166-2-SubdivisionCodes-MC.rdf ISO3166-2-SubdivisionCodes-MD.rdf ISO3166-2-SubdivisionCodes-ME.rdf ISO3166-2-SubdivisionCodes-MF.rdf ISO3166-2-SubdivisionCodes-MG.rdf ISO3166-2-SubdivisionCodes-MH.rdf ISO3166-2-SubdivisionCodes-MK.rdf ISO3166-2-SubdivisionCodes-ML.rdf ISO3166-2-SubdivisionCodes-MM.rdf ISO3166-2-SubdivisionCodes-MN.rdf ISO3166-2-SubdivisionCodes-MP.rdf ISO3166-2-SubdivisionCodes-MR.rdf ISO3166-2-SubdivisionCodes-MT.rdf ISO3166-2-SubdivisionCodes-MU.rdf ISO3166-2-SubdivisionCodes-MV.rdf ISO3166-2-SubdivisionCodes-MW.rdf ISO3166-2-SubdivisionCodes-MX.rdf ISO3166-2-SubdivisionCodes-MY.rdf

ISO3166-2-SubdivisionCodes-MZ.rdf ISO3166-2-SubdivisionCodes-NA.rdf ISO3166-2-SubdivisionCodes-NC.rdf ISO3166-2-SubdivisionCodes-NE.rdf ISO3166-2-SubdivisionCodes-NG.rdf ISO3166-2-SubdivisionCodes-NI.rdf ISO3166-2-SubdivisionCodes-NL.rdf ISO3166-2-SubdivisionCodes-NO.rdf ISO3166-2-SubdivisionCodes-NP.rdf ISO3166-2-SubdivisionCodes-NR.rdf ISO3166-2-SubdivisionCodes-NZ.rdf ISO3166-2-SubdivisionCodes-OM.rdf ISO3166-2-SubdivisionCodes-PA.rdf ISO3166-2-SubdivisionCodes-PE.rdf ISO3166-2-SubdivisionCodes-PF.rdf ISO3166-2-SubdivisionCodes-PG.rdf ISO3166-2-SubdivisionCodes-PH.rdf ISO3166-2-SubdivisionCodes-PK.rdf ISO3166-2-SubdivisionCodes-PL.rdf ISO3166-2-SubdivisionCodes-PM.rdf ISO3166-2-SubdivisionCodes-PN.rdf ISO3166-2-SubdivisionCodes-PS.rdf ISO3166-2-SubdivisionCodes-PT.rdf ISO3166-2-SubdivisionCodes-PW.rdf ISO3166-2-SubdivisionCodes-PY.rdf ISO3166-2-SubdivisionCodes-QA.rdf ISO3166-2-SubdivisionCodes-RO.rdf ISO3166-2-SubdivisionCodes-RS.rdf ISO3166-2-SubdivisionCodes-RU.rdf ISO3166-2-SubdivisionCodes-RW.rdf ISO3166-2-SubdivisionCodes-SA.rdf ISO3166-2-SubdivisionCodes-SB.rdf ISO3166-2-SubdivisionCodes-SC.rdf ISO3166-2-SubdivisionCodes-SD.rdf

ISO3166-2-SubdivisionCodes-SE.rdf ISO3166-2-SubdivisionCodes-SG.rdf ISO3166-2-SubdivisionCodes-SH.rdf ISO3166-2-SubdivisionCodes-SI.rdf ISO3166-2-SubdivisionCodes-SJ.rdf ISO3166-2-SubdivisionCodes-SK.rdf ISO3166-2-SubdivisionCodes-SL.rdf ISO3166-2-SubdivisionCodes-SM.rdf ISO3166-2-SubdivisionCodes-SN.rdf ISO3166-2-SubdivisionCodes-SO.rdf ISO3166-2-SubdivisionCodes-SR.rdf ISO3166-2-SubdivisionCodes-SS.rdf ISO3166-2-SubdivisionCodes-ST.rdf ISO3166-2-SubdivisionCodes-SV.rdf ISO3166-2-SubdivisionCodes-SY.rdf ISO3166-2-SubdivisionCodes-SZ.rdf ISO3166-2-SubdivisionCodes-TC.rdf ISO3166-2-SubdivisionCodes-TD.rdf ISO3166-2-SubdivisionCodes-TF.rdf ISO3166-2-SubdivisionCodes-TG.rdf ISO3166-2-SubdivisionCodes-TH.rdf ISO3166-2-SubdivisionCodes-TJ.rdf ISO3166-2-SubdivisionCodes-TL.rdf ISO3166-2-SubdivisionCodes-TM.rdf ISO3166-2-SubdivisionCodes-TN.rdf ISO3166-2-SubdivisionCodes-TO.rdf ISO3166-2-SubdivisionCodes-TR.rdf ISO3166-2-SubdivisionCodes-TT.rdf ISO3166-2-SubdivisionCodes-TV.rdf ISO3166-2-SubdivisionCodes-TW.rdf ISO3166-2-SubdivisionCodes-TZ.rdf ISO3166-2-SubdivisionCodes-UA.rdf ISO3166-2-SubdivisionCodes-UG.rdf ISO3166-2-SubdivisionCodes-UM.rdf

ISO3166-2-SubdivisionCodes-US.rdf
ISO3166-2-SubdivisionCodes-UY.rdf
ISO3166-2-SubdivisionCodes-UZ.rdf
ISO3166-2-SubdivisionCodes-VC.rdf
ISO2166 2 SubdivisionCodes VE rdf

ISO3166-2-SubdivisionCodes-VG.rdf
ISO3166-2-SubdivisionCodes-VI.rdf
ISO3166-2-SubdivisionCodes-VN.rdf
ISO3166-2-SubdivisionCodes-VU.rdf
ISO3166-2-SubdivisionCodes-WF rdf

ISO3166-2-SubdivisionCodes-WS.rdf
ISO3166-2-SubdivisionCodes-YE.rdf
ISO3166-2-SubdivisionCodes-ZA.rdf
ISO3166-2-SubdivisionCodes-ZM.rdf
ISO3166-2-SubdivisionCodes-ZW.rdf

This page intentionally left blank.

Annex C: Generating Ontologies from External Code Definitions

(informative)

C.1 Overview

This Annex describes how the OWL (RDF/XML) files in this specification are generated from the published ISO and UN Sources. This enables the automated generation of updated ontologies when ISO/UN publish their updates.

C.2 ISO 3166

The source is the XML file published by ISO (and available via subscription) as iso_country_codes.xml. This XML file is processed by two separate XSL files (details below) to produce the OWL files. There are common algorithms used by each of these files, as follows:

C.2.1 Camel Case

This turns a published country, subdivision or territory name into a camel case name used for the URI of the ontology element (a NamedIndividual). The steps are as follows:

- Split the name into tokens using the space character
- Convert initial character of each token to uppercase
- Normalize Unicode characters using the NFD algorithm and omit any characters outside the Basic Latin character set
- Remove apostrophes and periods
- Truncate the string at the first character that is not alphanumeric or hyphen

C.2.2 Country Name Overrides

In general, the URIs for countries use the above Camel Case algorithm applied to the published short name of the country (the English short name if there are many).

To ensure uniqueness of URIs, following countries are overridden before applying the above algorithm. Table C.1 shows the ISO 3166-1 two-character code and the name used.

Table C.1: ISO 3166-1 Overrides

ISO 3166-1 Alpha 2 Code	Country Name
СС	Cocos Keeling Islands
CD	Congo Democratic Republic Of
KP	Korea Democratic Peoples Republic Of
KR	Korea Republic Of

VG	Virgin Islands British
VI	Virgin Islands US

Issue #: LCC12-1, LCC12-15

C.2.3 Country Codes Processing

The file ISO-3166-1-CountryCodes.rdf is produced using the XSL file ISO-3166-Countries.xsl.

The outline of processing as follows:

- Generate the Ontology element
 - 1. Include boiler plate information using OMG's Specification metadata ontology.
 - 2. Insert the timestamp from the ISO XML file as the Dublin Core issued date of the ontology.
 - 3. Generate a versionIRI using a hard-coded OMG-format timestamp (needs to be updated each version)
- Generate Individuals for the two CodeSets (2 and 3-character alpha codes)
- Generate sameAs statements to allow use of URIs in the adopted version of the LCC Standard: United States, UnitedKingdom and CzechRepublic
- Generate Individuals for 3 Languages which are referenced by Country elements in ISO-3166 but not yet included in the ISO 639-2 Languages standard. They have language codes of 001, 002 and ers. The latter is included in ISO 639-3, but the 639-3 codes are not provided as a part of the LCC language ontologies in the LCC 1.0 Specification due to questions with respect to intellectual property rights defined on the registration authority (SIL) web site. Generate Individuals for 3 Languages which are referenced by Country elements in ISO-3166 but not yet included in the ISO-367-2 Languages standard. The have language codes of 001, 002 and crs. The latter is included in ISO-367-3 a dummy element for which is created in the same XSL.
- Process each Country as follows:
 - Generate URI using Country Name Overrides and Camel Case algorithms in previous section
 - 2. Process labels for country using specific ontology properties for English and French names (short, long, upper case) with other labels represented using hasLocalName
 - 3. Process each language marked as Administrative. Look up the 3-character language codefrom the ISO file in the LCC languages ontology file in order to find the correct LCC URI to link to.o Process each language marked as Administrative. Look up the 3 character language code from the ISO file in the LCC languages ontology file in order to find the correct LCC URI to link to.
 - 4. Create an rdfs:label for each short-name which uses (via language code) a language marked as administrative.
 - 5. Include any Remarks in English as values of the hasRemarks property.

6. Process the 2- and 3-character codes as separate NamedIndividuals of type Alpha2Code and Alpha3Code respectively.

<u>Issue #: LCC12-1, LCC12-15</u>

C.2.4 Subdivision Codes Processing

The XSL file ISO-3166-Subdivisions.xsl produces many ontology files in the subdirectory Regions, each with the name ISO3166-2-SubdivisionCodes-XX.rdf where XX is the 2-character code for the country. A file is only produced if the country has reported subdivisions or territories.

A further output is the list of such files which is incorporated into the About file by adding boilerplate.

The outline of processing is as follows:

- For each country that has a subdivision or territory
 - 1. Create a file in the Regions subdirectory
 - 2. Generate the Ontology element
 - a) Include boiler plate information using OMG's Specification metadata ontology.
 - b) Insert the timestamp from the ISO XML file as the Dublin Core issued date of the ontology.
 - c) Generate a versionIRI using a hard-coded OMG-format timestamp (needs to be updated each version)
 - d) For each category (e.g., "county", "district") for the country in the ISO XML file:
 - Generate an Individual of class GeographicRegionKind. The URI is the English name of the eategory converted to Camel Case and appended to the URI of the country-specific ontology.• Generate an Individual of class GeographicRegionKind. The URI is the (numeric) id property of the category and appended to the URI of the country-specific ontology with a suffix of "-RegionKind"
 - Create a rdfs:label for each category-name which uses (via language code) a language marked as administrative.
 - e) For each subdivision in the ISO XML file
 - Generate an individual of class CountrySubdivision. The URI is the English name of the subdivision converted to Camel Case and appended to the URI of the country-specific ontology.• Generate an individual of class CountrySubdivision. The URI is the code of the subdivision (the 2 character language code followed by hyphen and a region code e.g. US-TX) appended to the URI of the country-specific ontology with a suffix of "-Subdivision". The following overrides in Table C-2, below, are required to ensure uniqueness, where a country has subdivisions with the same name at different levels. The overrides provided in Table C-2, below, are required to ensure uniqueness, where a country has subdivisions with the same name at different levels.

Issue #: LCC11-9LCC12-15

Table C.2: ISO 3166-2 Country Subdivision / Code Overrides

ISO 3166-2 Coo	de Country Subdivision Name
AZ-SA	Ski-Municipality
AZ-YE	Yevlax-Municipality
AZ-LA	Lnkran-Municipality
BG-22	SofiaStolitsa
HU-VM	Veszprem-City
LA-VT	Viangchan-Prefecture
MU-PU	PortLouis-City
MZ-MPM	Maputo-City
SB-CT	CapitalTerritoryHoniara
TW-HSZ	Hsinchu-City
TW-CYI	Chiayi-City
UZ-TK	Toshkent-City

- Link to the category via isClassifiedBy property
- Link to the country and any parent subdivision
- If the ISO file has property subdivision-related-country then create a sameAs link tothe element in the ISO-3166-1 ontology
- Process the subdivision code as an Individual of class Geographic Region Identifier
- Recursively process any subdivisions of the subdivision Link to the category via isClassifiedBy property
- Create a rdfs:label for each subdivision-locale name which uses (via language code) a language marked as administrative.
- Link to the country and any parent subdivision
- Create a further individual with a URI obtained by appending the camelCased first administrative name to the URI of the country-specific ontology; and with no properties except a sameAs link to the main Individual.
- If the ISO file has property subdivision-related-country then create a sameAs link to the element in the ISO-3166-1 ontology
- Process the subdivision code as an Individual of class GeographicRegionIdentifier.

 The URI is the code of the subdivision appended to the URI of the country-specific ontology with a suffix of "-RegionIdentifier".
- Recursively process any subdivisions of the subdivision
- f) For each territory in the ISO XML file
 - Generate an individual of class Territory

- Link to the category "Territory" via isClassifiedBy property
- *Link to the country* Generate an individual of class Territory. The URI is the (numeric) id property of the territory and appended to the URI of the country-specific ontology with a suffix of "-Territory".
- Create a rdfs:label for each territory-name which uses (via language code) a language marked as administrative.
- Link to the category "Territory" via isClassifiedBy property
- Link to the country

C.3 UN M49 Region Codes

The UN M49 information is used to create regions at different levels. The processing is as follows, and makes use of two tools prior to applying XSL.

- TARQL, to convert from CSV to RDF (Turtle). Available at https://github.com/tarql/releases. Note that release 1.2 or later is required.
- Rapper (part of Raptor), to convert from turtle to RDF/XML. Available from http://download.librdf.org/source/. Version used was 2.0.15.

The steps are:

- Download the English CSV file as M49.csv from the UN site https://unstats.un.org/unsd/methodology/m49/overview/
- Edit the column headers in Row 1 to remove all spaces and hyphens
- Run TARQL on the CSV file using the SPARQL file M49.sparql included in this specification. The command line is as follows:

```
tarql -dedup 1000 M49.sparql M49.csv >m49.rdf
```

• Run rapper to convert to RDF/XML. The command line is as follows.

```
rapper -I turtle -o rdfxml-abbrev m49.rdf >m49.xml
```

• Apply M49-Format.xsl to the output to clean up the ontology and add boiler plate.

Overall the conversion is as follows. In general, each populated column in the CSV file results in an extra level of GeographicRegion Individual; each is linked to its parent using property isSubregionOf.

At the lowest level, that of countries, new individuals are not created, but triples are added linking the counties in the ISO3166-CountryCodes ontology to the M49 ontology. The 3-letter country code from the CSV file is used to look up the correct country URI in the ISO3166-CountryCodes.rdf file.

For each column in the original CSV file the following table states the corresponding ontology element. Columns not mentioned here are ignored. Where a value is repeated only one element is created (e.g., Africa appears in many rows but only one Individual is created). The ontology also includes declarations of Individuals for four GeogarphicRegionKinds which are used as per Table C.3, below.

Table C.3: ISO 3166-2 Country Subdivision / Code Overrides

Column	Ontology Mapping
Global Name	GeographicRegionKind = Planet
Region Name	GeographicRegionKind = Continent
Subregion Name	GeographicRegionKind = Region
Intermediate Region Name	GeographicRegionKind = Subregion
Country or Area	Used to lookup country in ISO3166-CountryCodes.rdf
M49 Code	NumericRegionCode property

This page intentionally left blank.